

Edisto Basin Groundwater Management Plans Overview

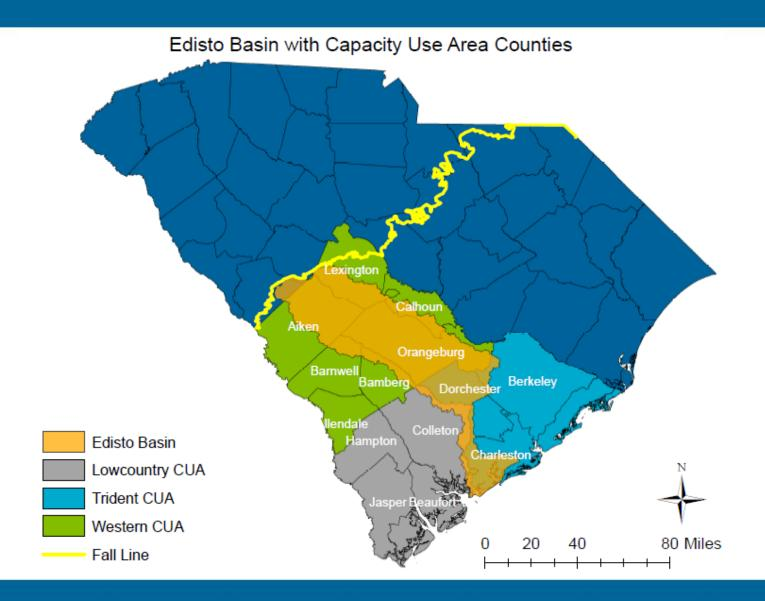
October 20, 2021 Meeting #16



Background

- 3 Capacity Use Areas (CUAs) across Edisto Basin:
 - Western largest at 7 counties est. November 2018
 - Lowcountry 4 counties originally est. July 1981 (Hampton added January 2008)
 - Trident 3 counties est. August 2002







Progress with Groundwater Management Plans (GWMP)

- GWMP for each area has been completed
- Evaluations for Trident and Lowcountry (still in draft) have been completed
 - Western evaluation will be done in 2023, year before permit renewals



Strategies for the Edisto CUAs GWMPs

- Reduction of GW withdrawals in areas of concentrated pumping
- 2. Review permit applications based on demonstrated reasonable use
- Establish a comprehensive GW monitoring program
- Establish a conservation education plan for the general public and existing GW withdrawers
- 5. Regulation and Planning/Issue permits in accordance with the GWMP



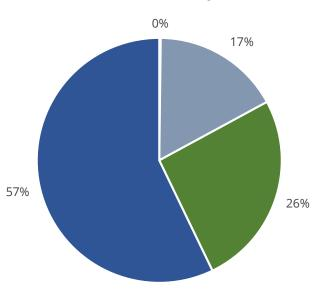
Western GWMP Observations

- Historic reported groundwater use increased until around 2017 and has leveled out (largest increase was in irrigation)
- Population across Western counties has increased from 520,813 to 610,177 over 17 years (in Aiken and Lexington counties)



Aiken County 2018 Use by Sector

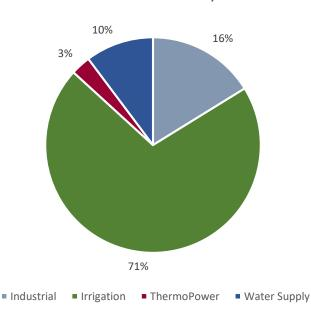






Allendale County 2018 Use by Sector

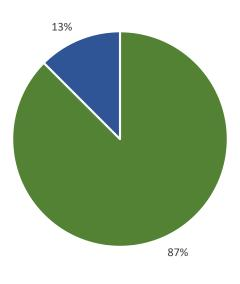
Allendale County





Barnwell County 2018 Use by Sector

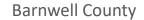
Bamberg County

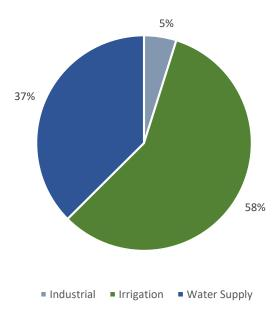


■ Irrigation ■ Water Supply



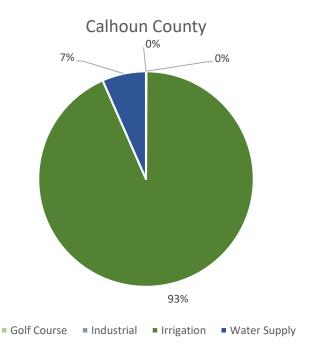
Bamberg County 2018 Use by Sector







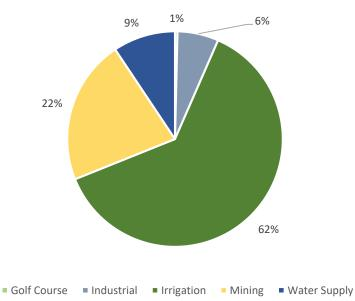
Calhoun County 2018 Use by Sector





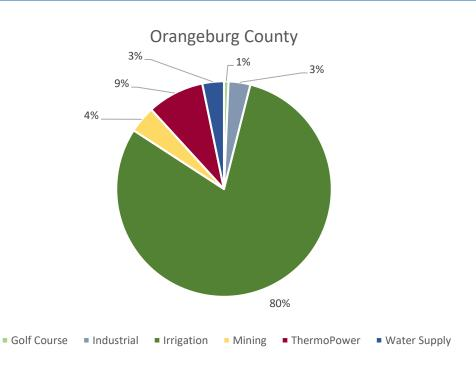
Lexington County 2018 Use by Sector





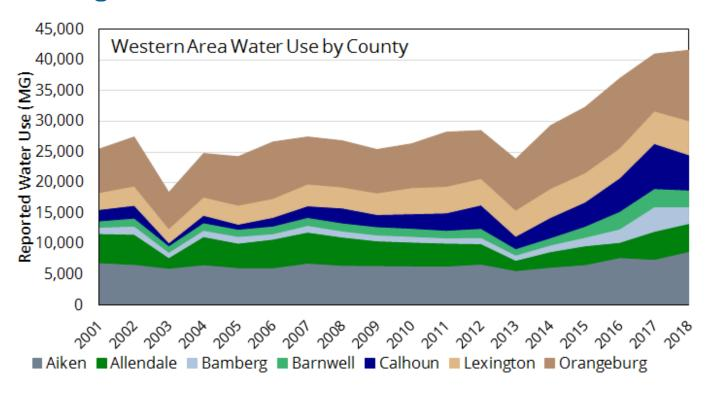


Orangeburg County 2018 Use by Sector



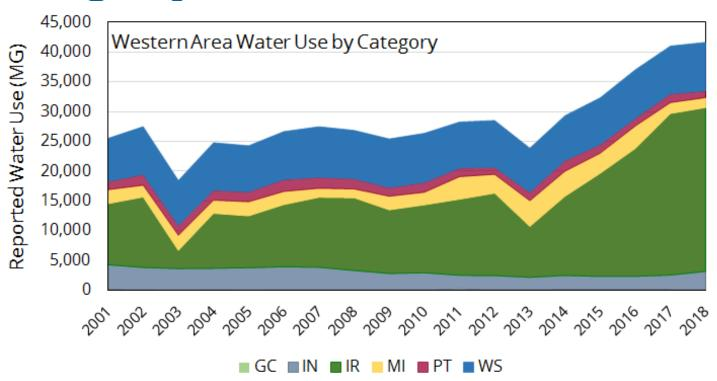


Western Area Water Use by County



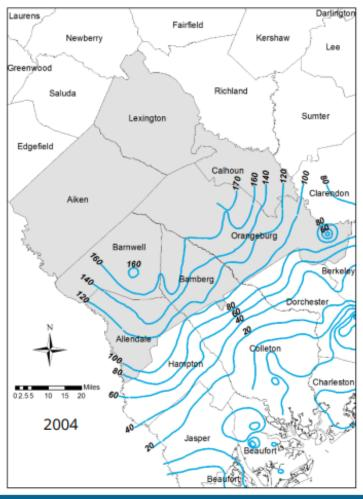


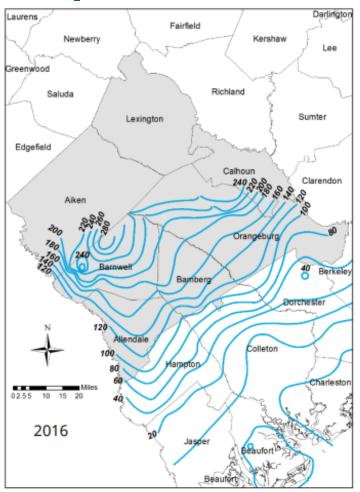
Wester Area Water Use by Category



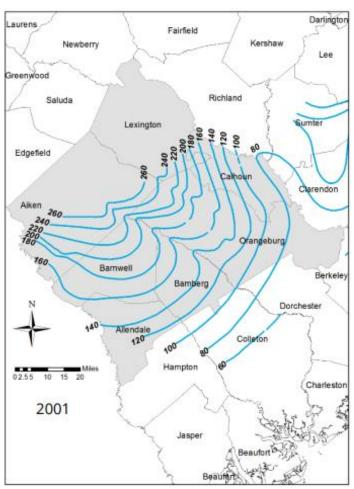


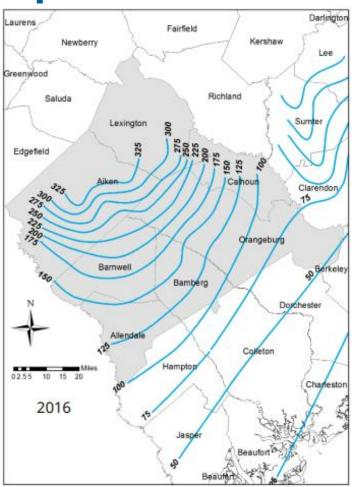
Floridan/Gordon Aquifer



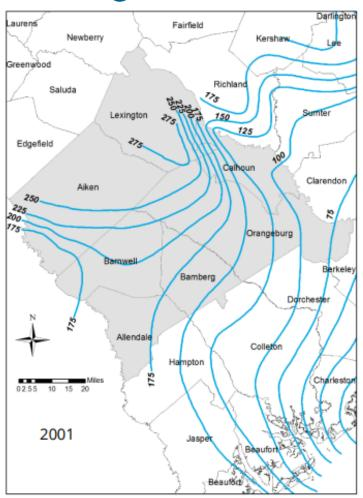


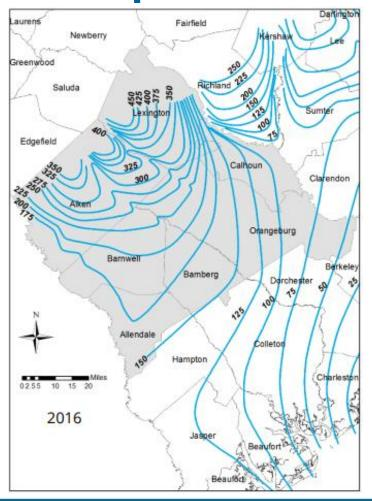
Crouch Branch Aquifer





McQueen Branch Aquifer







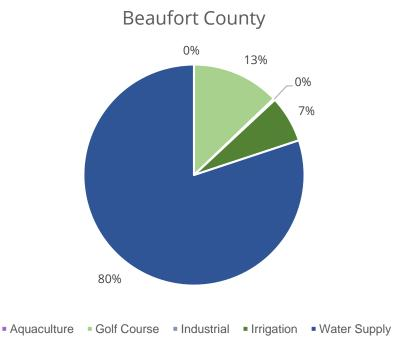
Data Compiled for Lowcountry Report (Currently in Draft)

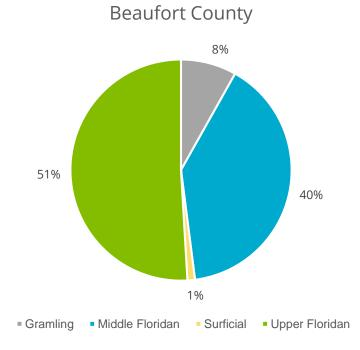
- Historic use has increased across sectors, mostly irrigation (due to increased reporting)
- Population has increased across Lowcountry by 60,635 from 2000 to 2015



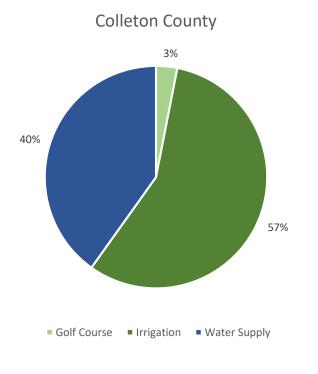
Beaufort County 2021 Use by



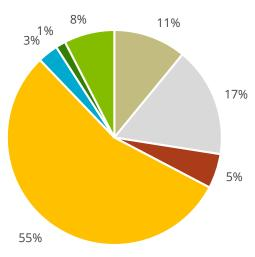




Colleton County 2021 Use by Sector and Aquifer





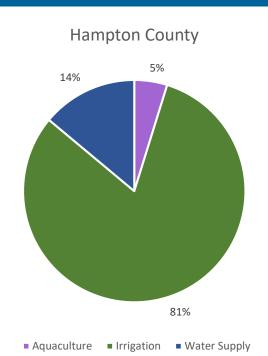


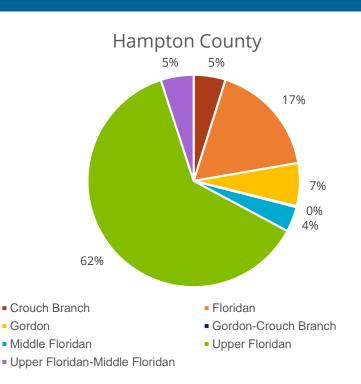
- Aquifer Zone Used By Edisto Beach
- Crouch Branch
- Middle Floridan
- Upper Floridan

- Charleston
- Gordon
- Middle Floridan-Gordon



Hampton County 2021 Use by Sector and Aquifer

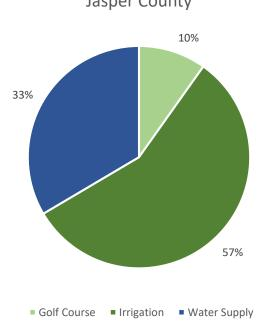


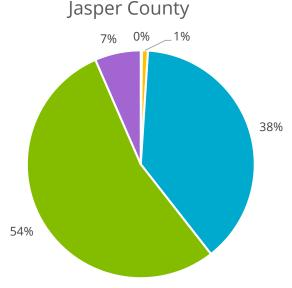




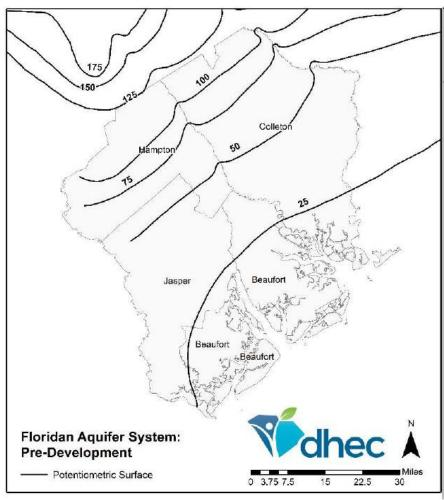
Jasper County 2021 Use by Sector and Aquifer

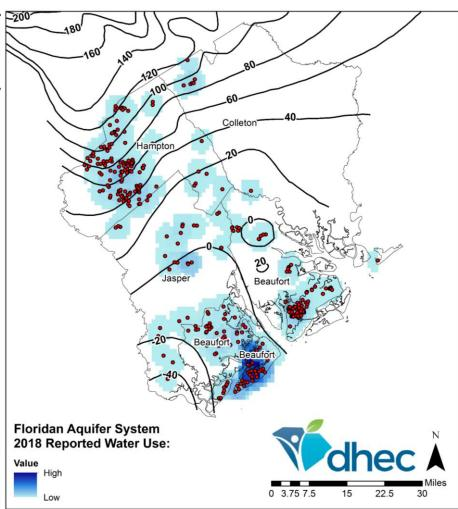




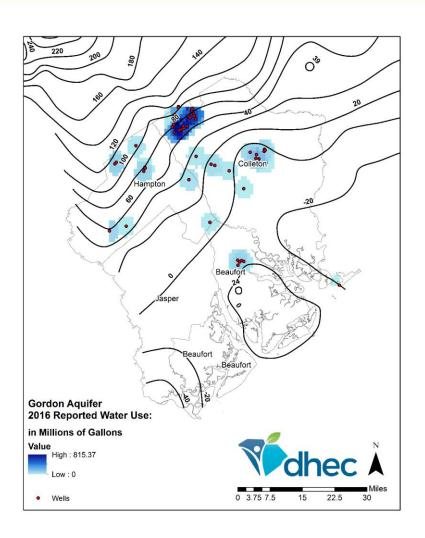


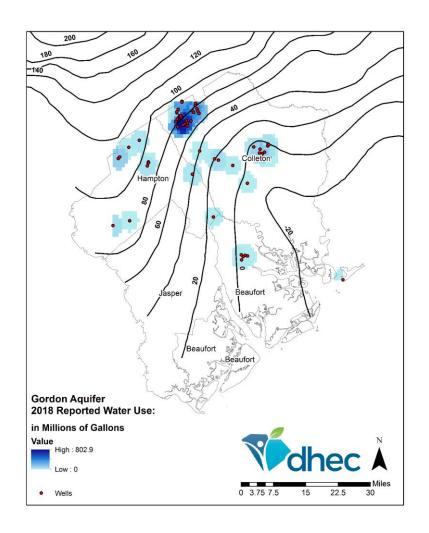




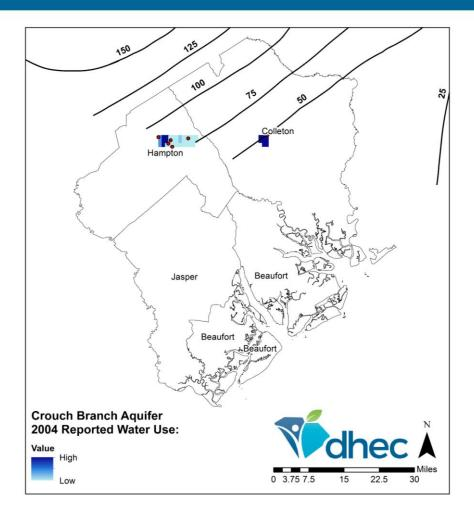


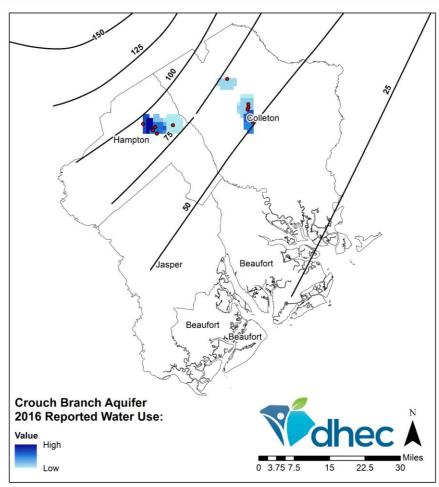




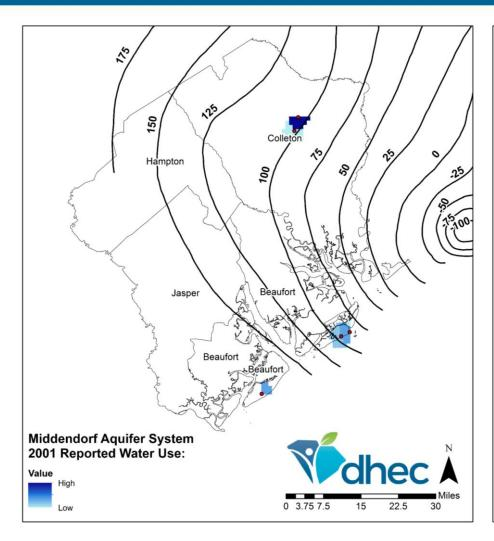


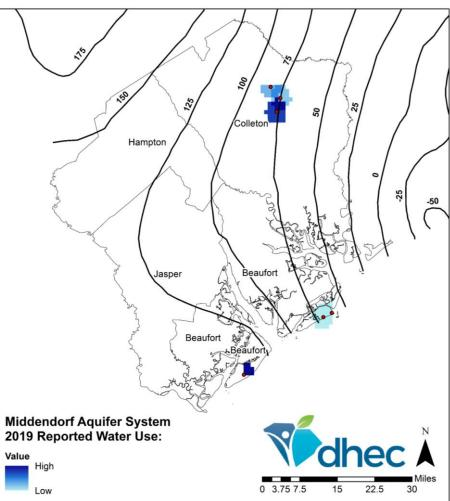














Recommendations from Lowcountry (Draft) Evaluation

- Suggests limiting withdrawals from the Upper Floridan due to saltwater intrusion and declining water levels
- Using aquifer storage and recovery (ASR) wells when appropriate



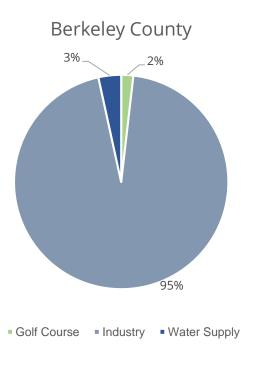
Data Compiled for Trident Report (Written in 2017)

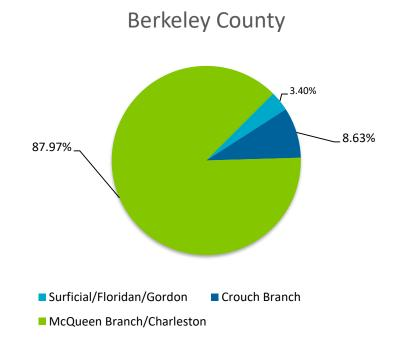
- Permitted use and aquifer use
- Potentiometric maps of pertinent regional aquifers

Data from evaluation is based on 2016 use



Berkeley County 2016 Use by Sector and Aquifer

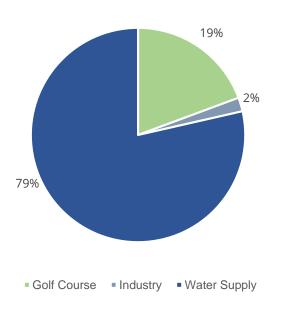




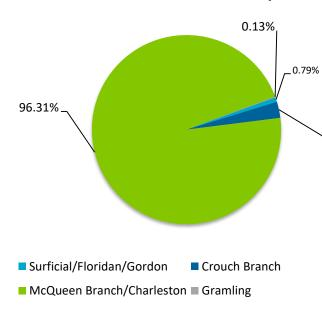


Charleston County 2016 Use by Sector and Aquifer

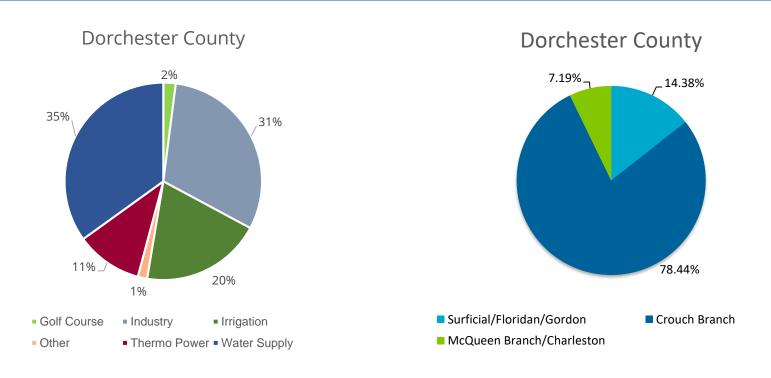




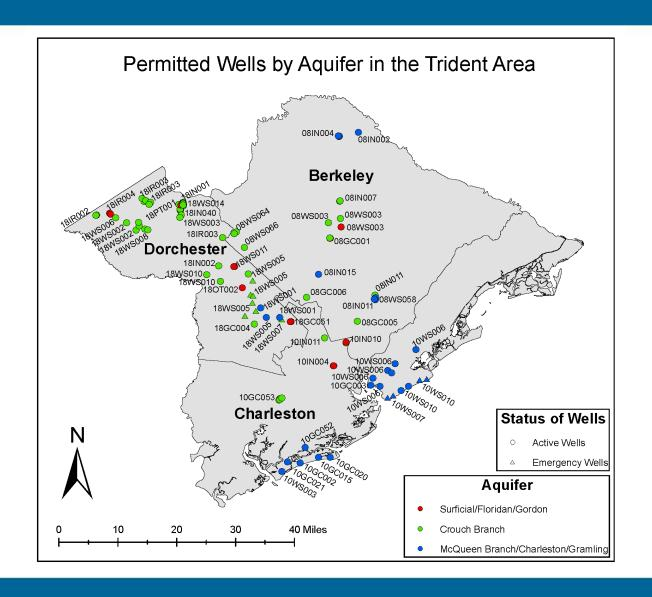
Charleston County



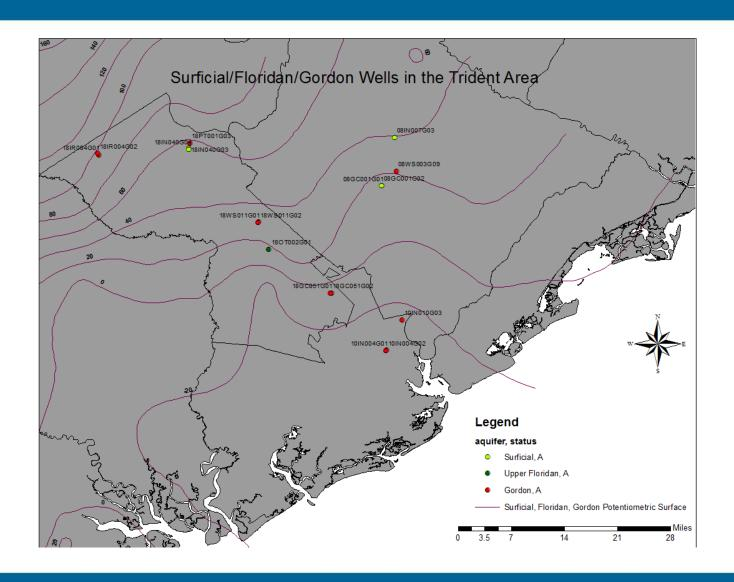
Dorchester County Use by Sector



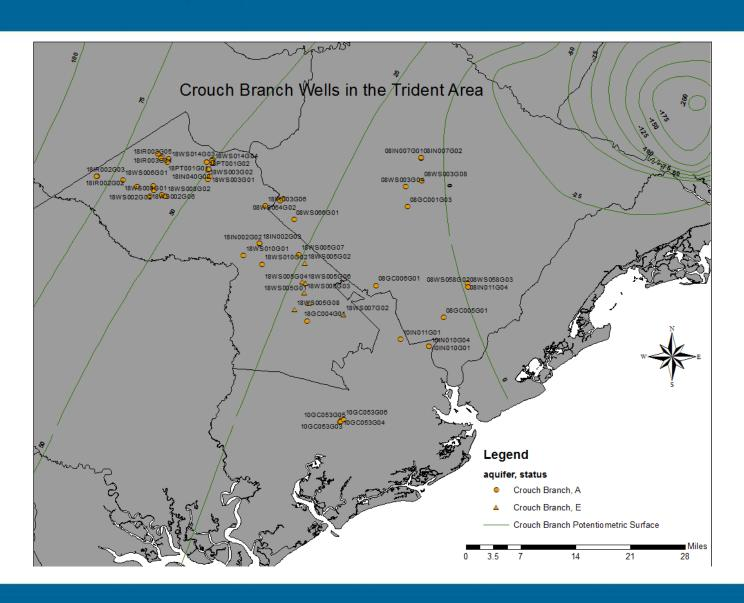




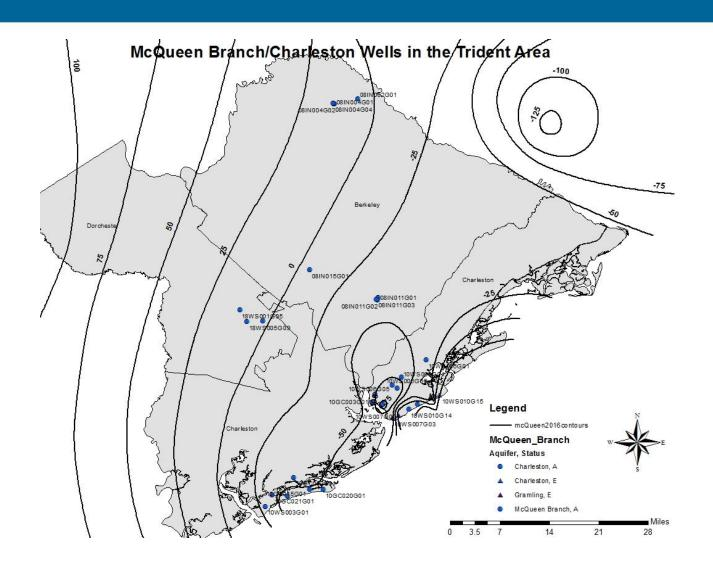














Recommendations from Trident Evaluation

- Reduce withdrawals in McQueen Branch and Charleston Aquifers
- Increase use of ASR wells and artificial recharge (AR)
- Infrastructure audits for PWS systems
 - Encourage conservation by PWS customers



Strategies for the Edisto CUAs GWMPs

- Reduction of GW withdrawals in areas of concentrated pumping
- 2. Review permit applications based on demonstrated reasonable use
- Establish a comprehensive GW monitoring program
- Establish a conservation education plan for the general public and existing GW withdrawers
- 5. Regulation and Planning/Issue permits in accordance with the GWMP



General Notes Compared with Strategies

- Look to decrease use in aquifers when appropriate – Strategies 1, 2, 3, and 5
- ASR wells when appropriate Strategies 1 and 5
- Infrastructure audit Strategies 2, 4, and 5



CONTACT US

Leigh Anne Monroe, Manager 803-898-2415 monroela@dhec.sc.gov

> Rob Devlin, Director 803-898-3798 devlinrj@dhec.sc.gov

Stay Connected









