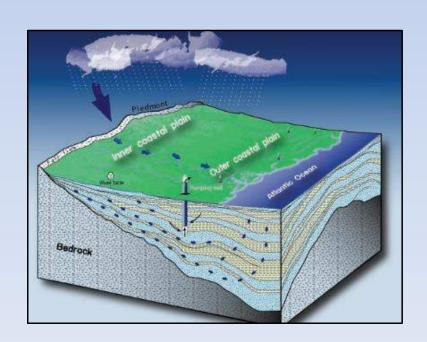






# Simulation of Groundwater Flow in the Edisto River Basin, South Carolina

Greg Cherry, Matt Petkewich, and Andrea Hughes
US Geological Survey – South Atlantic Water Science Center





### Overview of Scenarios

Base Scenario	Modifications
Moderate Growth	Irrigation Efficiency: Based on an assumption of a continued increase in irrigation efficiency, water use from all irrigation wells was reduced by 15%.
High Growth	Relocate Future Pumping Demand: Projected increases in water use for the Crouch Branch aquifer wells in Calhoun County were moved to the McQueen Branch aquifer.
High Growth	Increased Recharge: Beginning in 2021, recharge to the model was increased by 20%.



#### Overview of Simulation Results

Potentiometric Maps • Breach of Aquifer Maps • Hydrographs of Index Wells

**Potentiometric Maps:** Gordon aquifer maps were excluded because they are largely unchanged. Increased recharge scenario maps were excluded because at map scale, the slight changes are not visible. New scenario results are presented side-by-side with the base scenario from which they were produced.

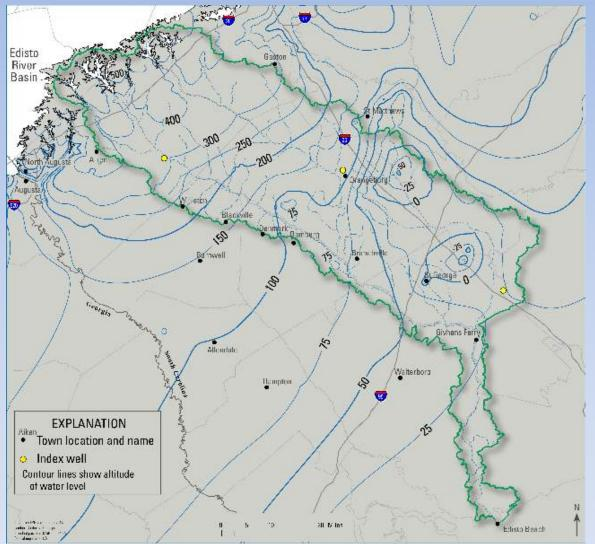
**Breach of Aquifer Maps:** Breach of aquifer maps from the newest scenario results are compared side-by-side with the base scenario from which they were produced.

**Hydrographs:** hydrographs for all the new scenarios are presented for all 9 of the index wells (3 wells for each of the 3 aquifers).

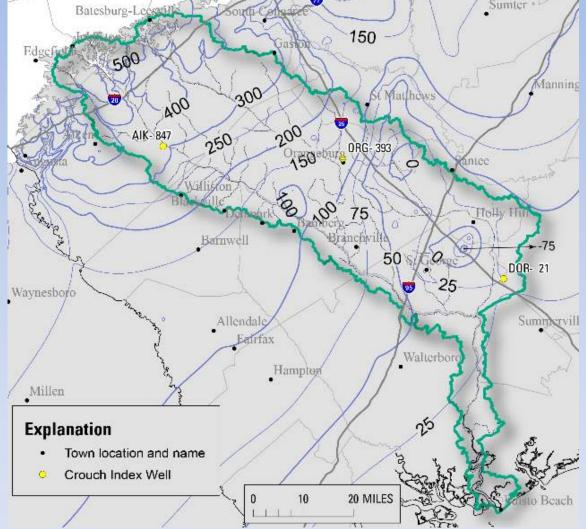


## Moderate Growth Scenario – Crouch Branch aquifer (layer 9)

2070 (69 MGD)



2070: Irrigation Reduced by 15%\* Sumter \* 150

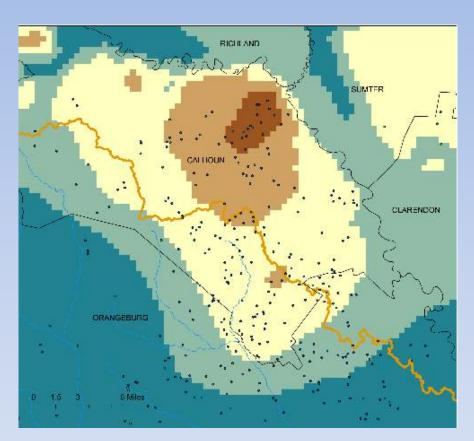


\*Reduction based on assumption of improved irrigation efficiency.

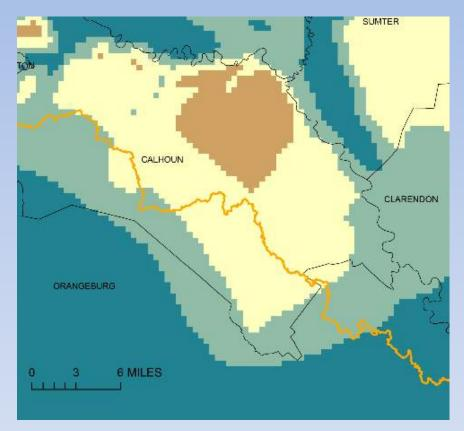
U.S. Department of the Interior U.S. Geological Survey




#### Simulated Heads Relative to Top of Crouch Branch aquifer (L9)



2070 Moderate Growth Scenario



2070: Irrigation Reduced by 15%\*

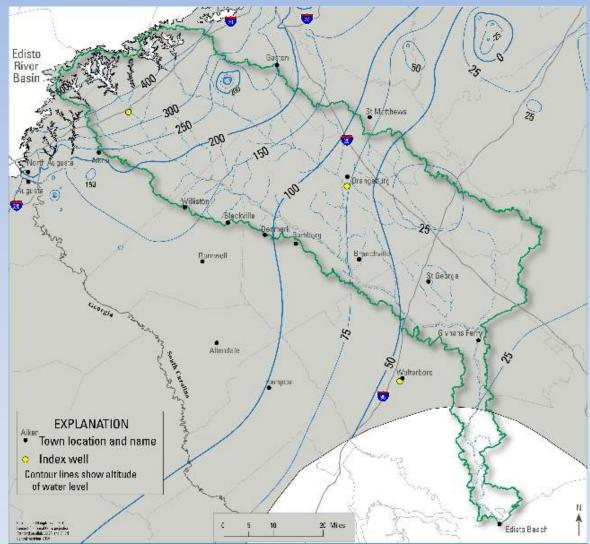


U.S. Department of the Interior U.S. Geological Survey



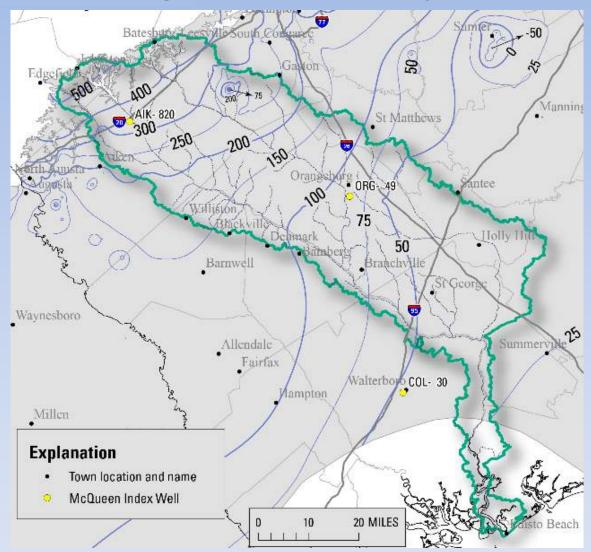
Moderate Growth Scenario – McQueen Branch aquifer (layer 11) 2070: Irrigation Reduced by 15%\*

2070 (20 MGD)



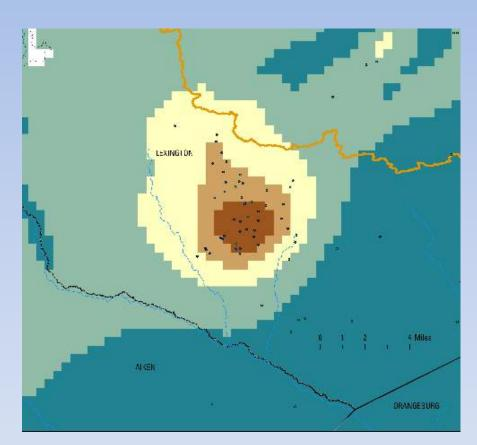
\*Reduction based on assumption of improved irrigation efficiency.





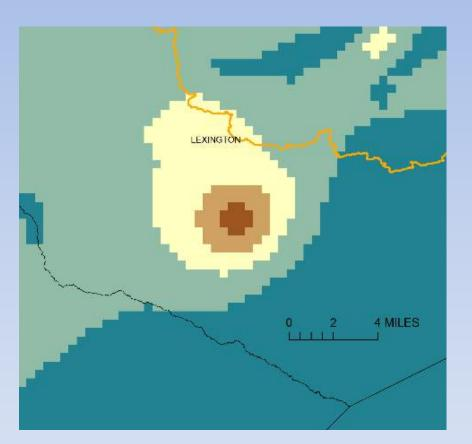


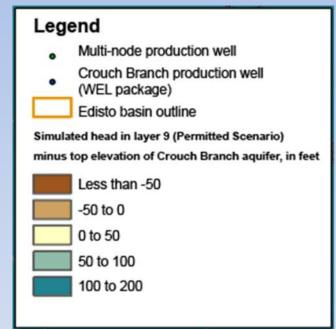
# **USGS**Simulated Heads Relative to Top of McQueen Branch aquifer (L11)



2070 Moderate **Growth Scenario** 

U.S. Department of the Interior U.S. Geological Survey



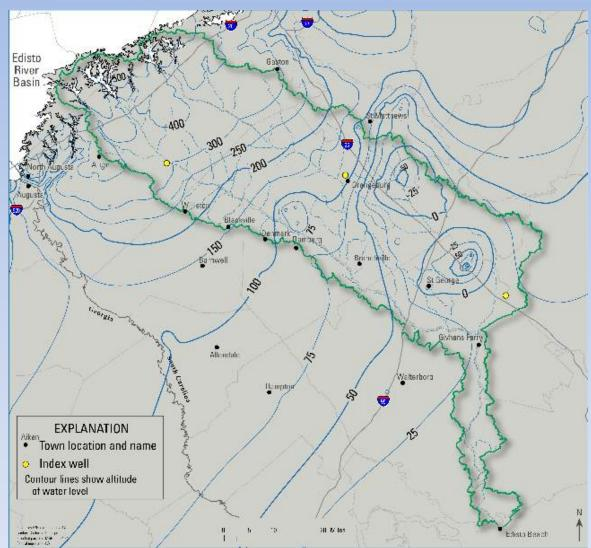



2070: Irrigation Reduced by 15%\*

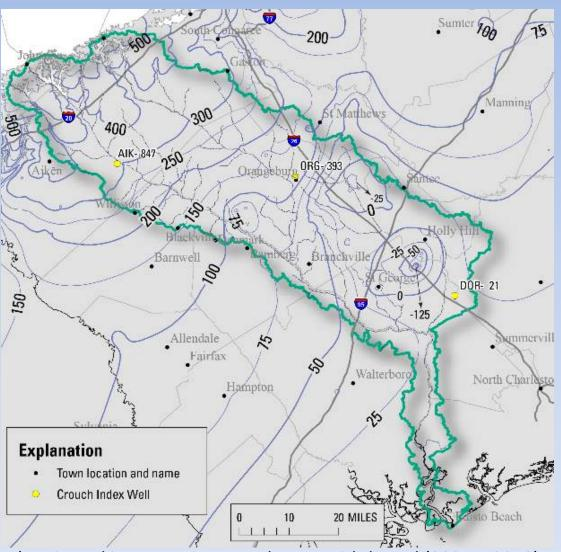
\*Reduction based on assumption of improved irrigation efficiency.



# High Growth Scenario – **Crouch Branch** aquifer (layer 9) 2070 (75 MGD) 2070: Relocate New Pumping\*



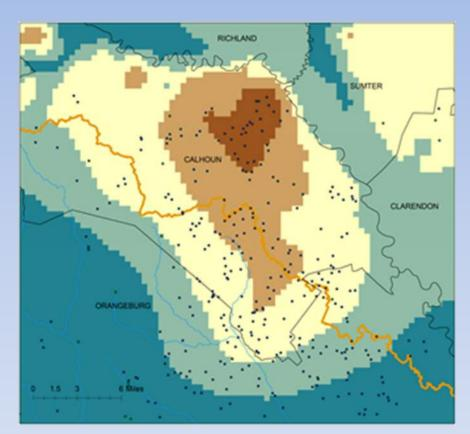




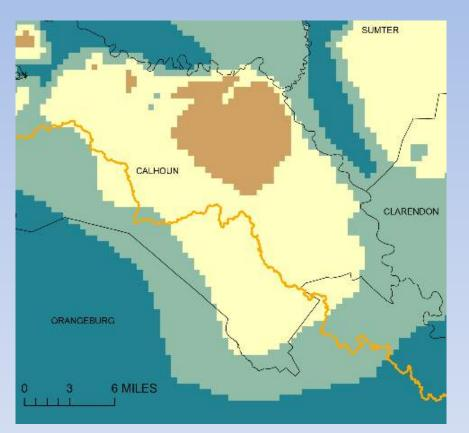
\*Projected increases in groundwater withdrawal (2021 – 2070) moved from Crouch Branch to McQueen Branch in Calhoun Co.



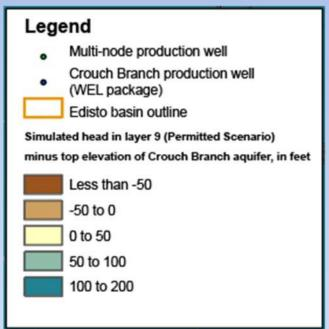
#### Simulated Heads Relative to Top of Crouch Branch aquifer (L9)



2070 High Growth Scenario



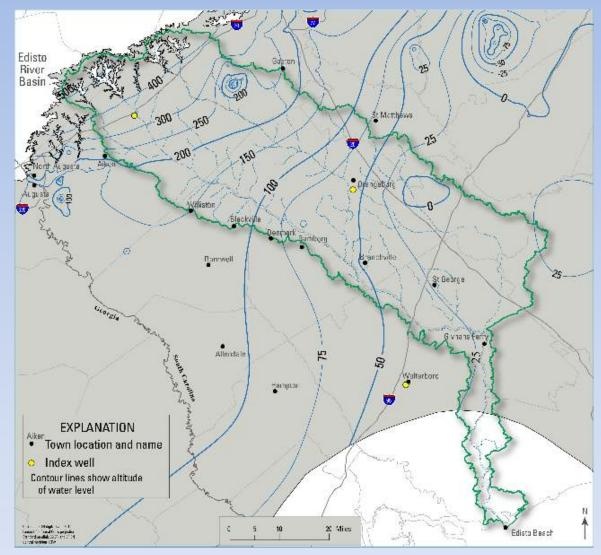
2070: Projected Growth relocated to McQueen Branch



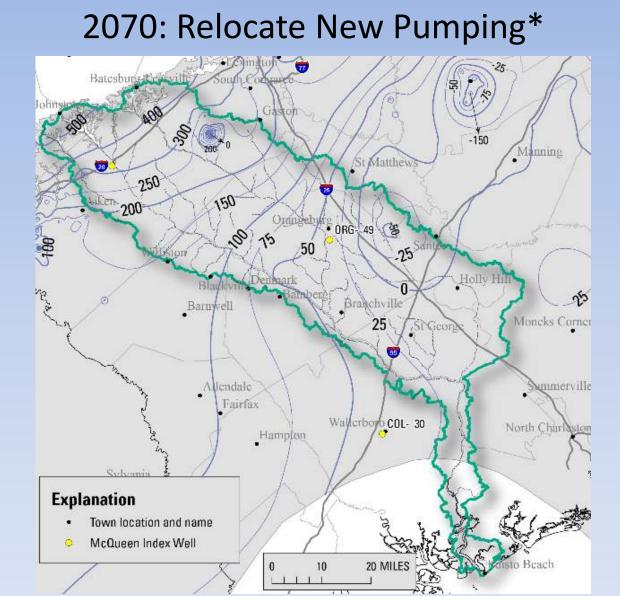


#### High Growth Scenario – McQueen Branch aquifer (layer 11)

2070 (23 MGD)



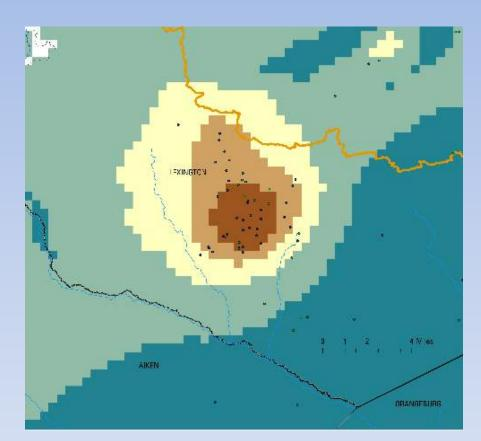
U.S. Department of the Interior U.S. Geological Survey



\*Projected increases in groundwater withdrawal (2021 – 2070) moved from Crouch Branch to McQueen Branch in Calhoun Co.



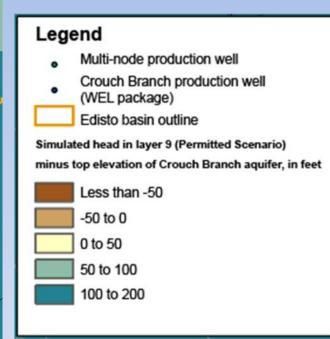
# **USGS**Simulated Heads Relative to Top of McQueen Branch aquifer (L11)



2070 High Growth Scenario

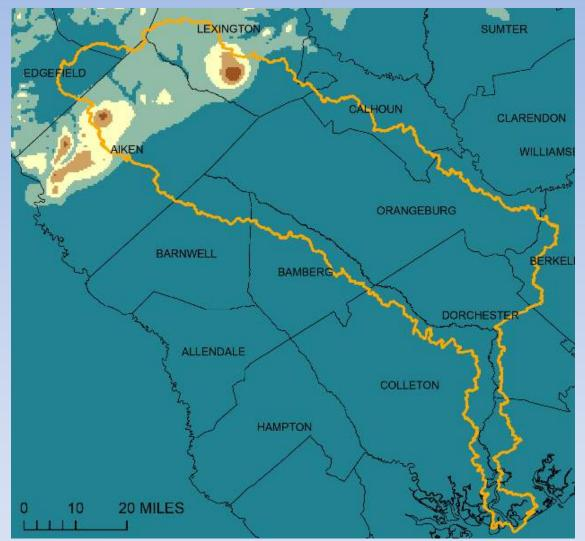


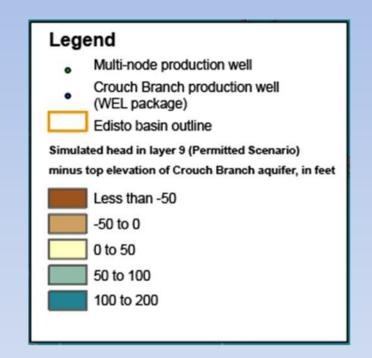
2070: Projected Growth relocated to McQueen Branch





### Simulated Heads Relative to Top of McQueen Branch aquifer (L11)





2070: Projected Growth relocated to McQueen Branch



#### **EXPLANATION**



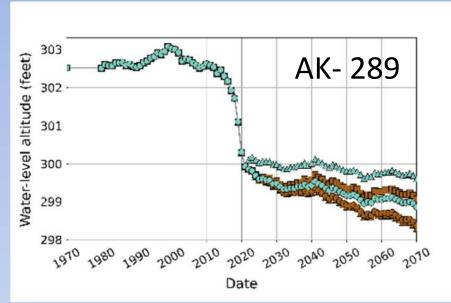


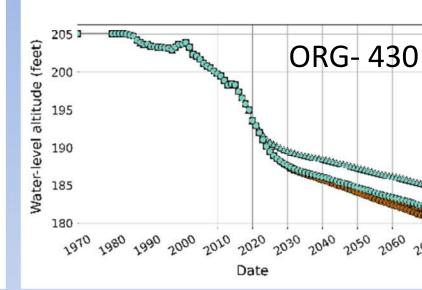
High Growth

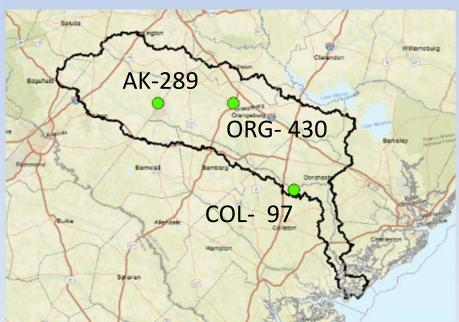
Relocate Pumping

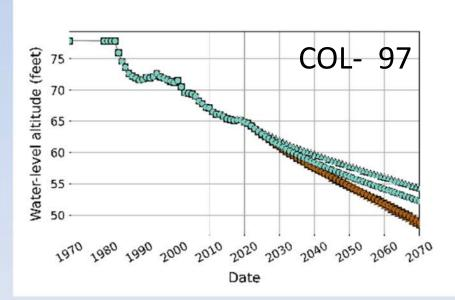
Increase Recharge

### Simulated water levels in the Gordon aquifer











#### Simulated water levels in the Crouch Branch aquifer

#### **EXPLANATION**

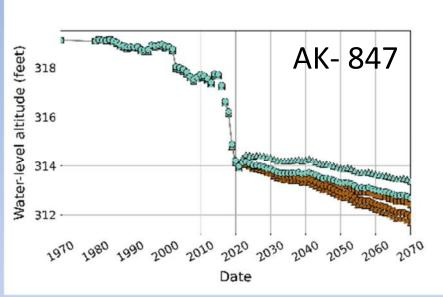


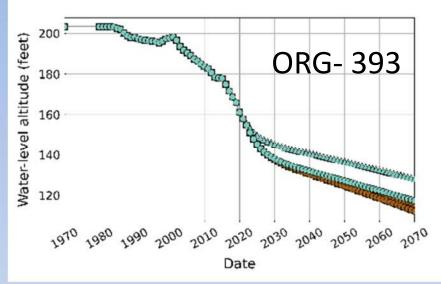


High Growth

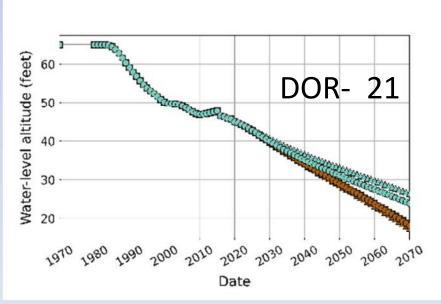
Relocate Pumping

Increase Recharge









U.S. Department of the Interior U.S. Geological Survey



#### Simulated water levels in the McQueen Branch aquifer

#### **EXPLANATION**

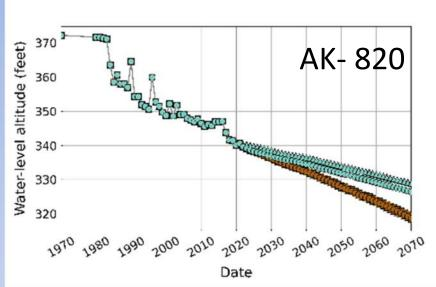


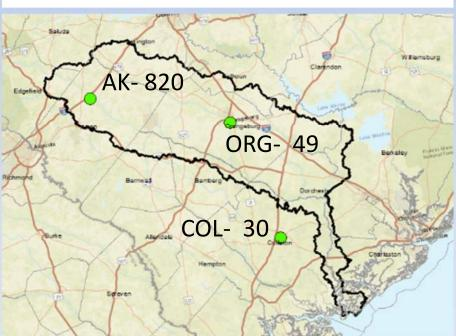


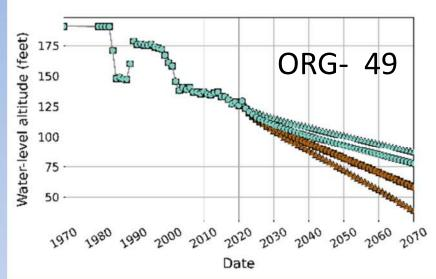
High Growth

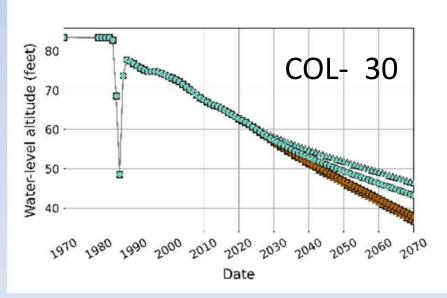
Relocate Pumping

Increase Recharge











Andrea Hughes
<a href="mailto:ahughes@usgs.gov">ahughes@usgs.gov</a>
803-543-4729

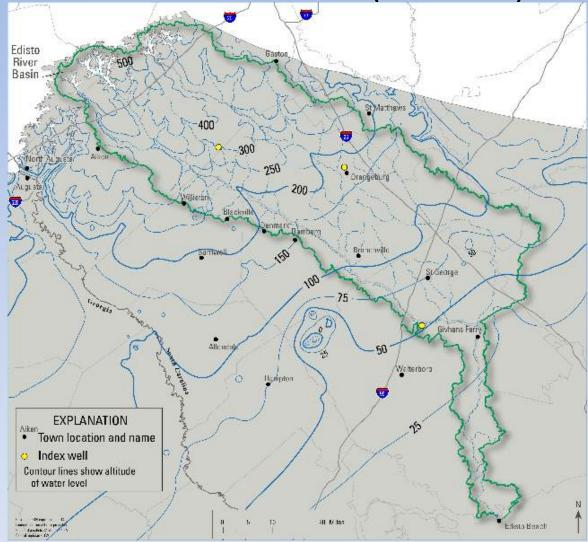
Greg Cherry
gccherry@usgs.gov
470-557-0868

Matt Petkewich mdpetkew@usgs.gov 803-727-9041



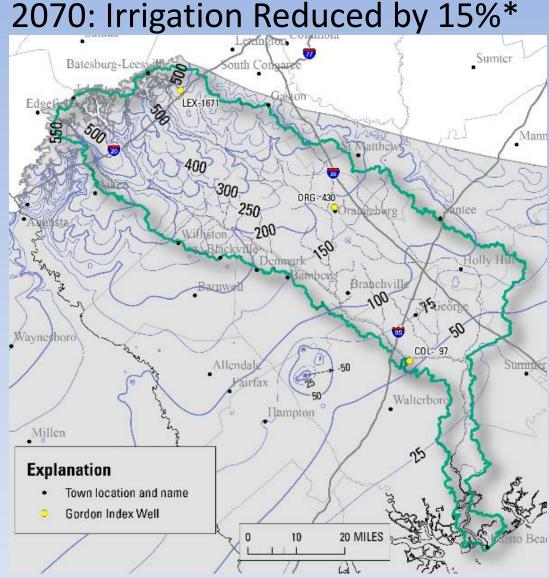
#### Moderate Growth Scenario - Gordon aquifer (layer 7)

2070 (8.9 MGD)



\*Reduction based on assumption of improved irrigation efficiency.

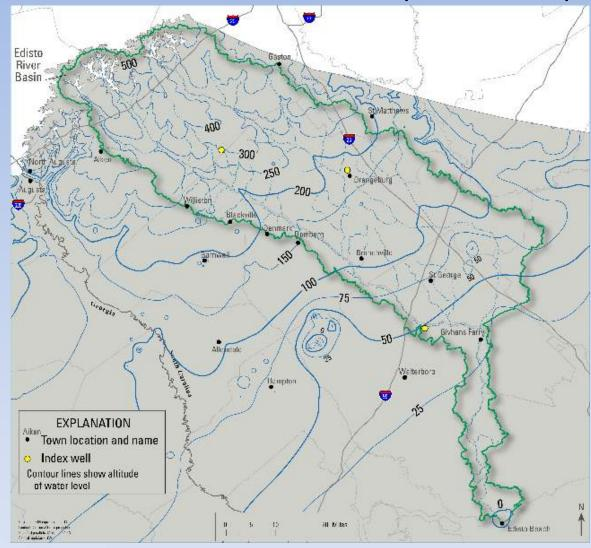
U.S. Department of the Interior
U.S. Geological Survey





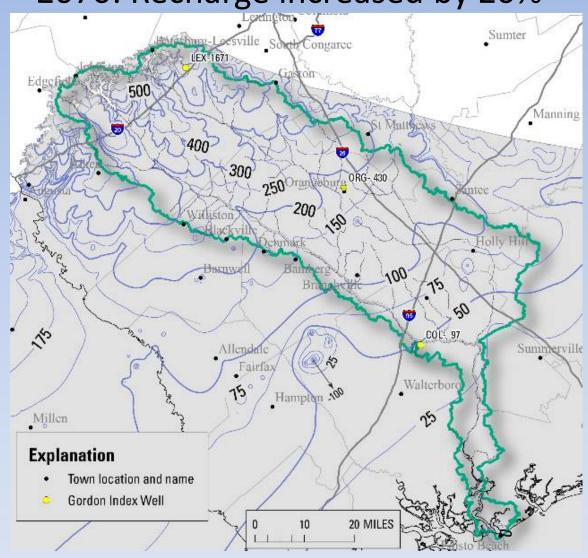
#### High Growth Scenario - Gordon aquifer (layer 7)

2070 (10.0 MGD)



U.S. Department of the Interior U.S. Geological Survey

2070: Recharge increased by 20%\*

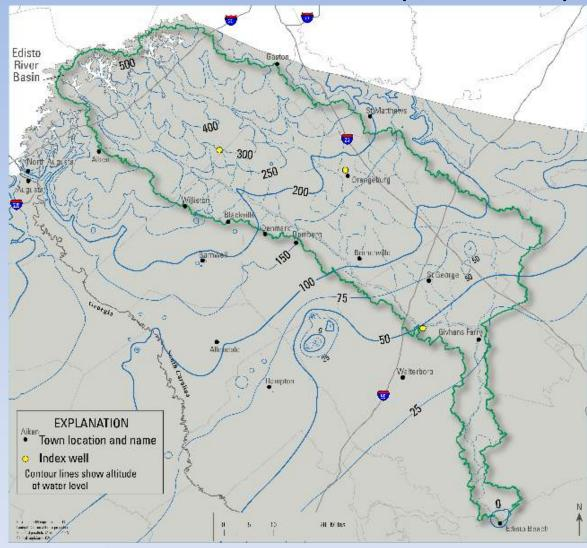


<sup>\*</sup>Increased recharge for 2021 – 2070 by 20%.



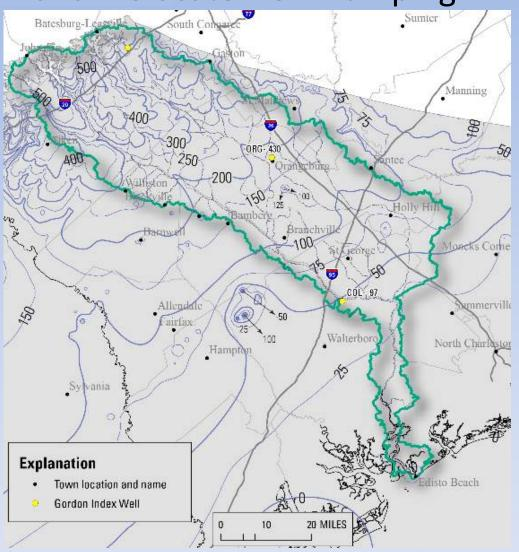
#### High Growth Scenario - Gordon aquifer (layer 7)

2070 (10.0 MGD)



U.S. Department of the Interior U.S. Geological Survey

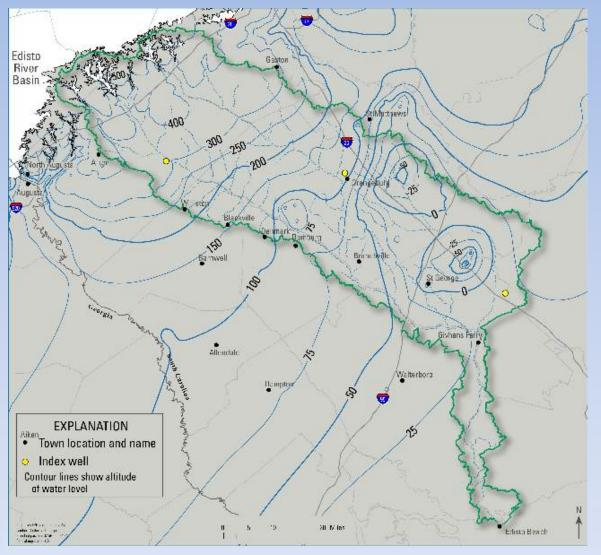
2070: Relocate New Pumping\*

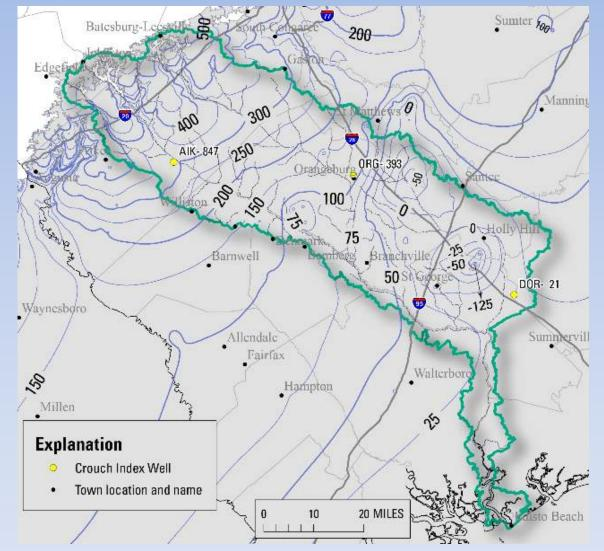


<sup>\*</sup>Projected increases in groundwater withdrawal (2021 – 2070) moved from Crouch Branch to McQueen in Calhoun Co.



# High Growth Scenario – Crouch Branch aquifer (layer 9) 2070 (75 MGD) 2070: Recharge increased by 20%\*





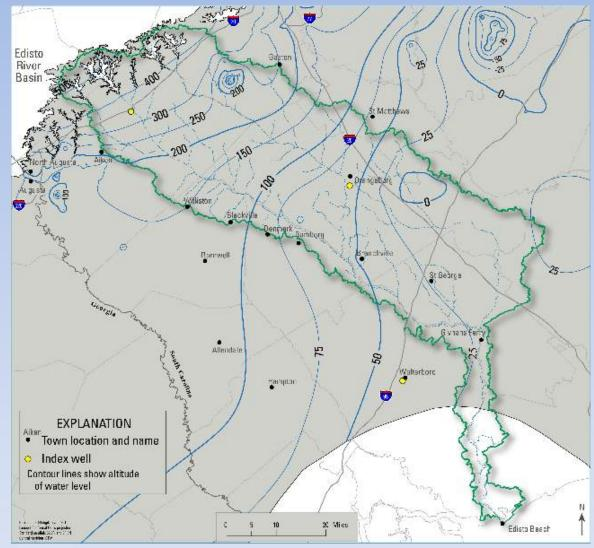
\*Increased recharge for 2021 – 2070 by 20%.

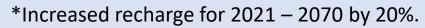
U.S. Department of the Interior U.S. Geological Survey




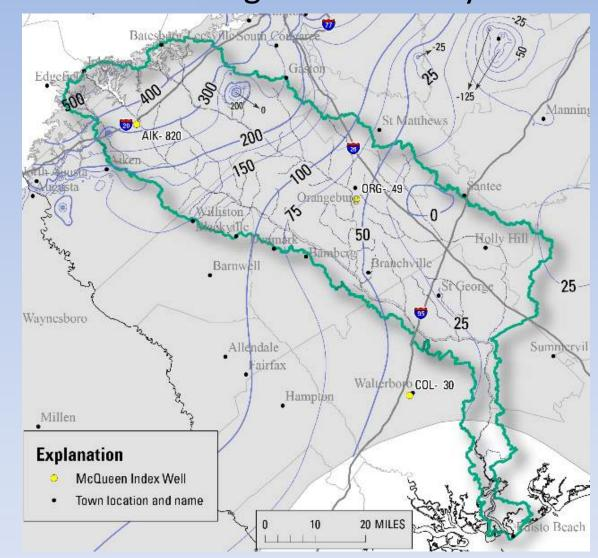
High Growth Scenario – McQueen Branch aquifer (layer 11) 2070: Recharge increased by 20%\*

2070 (23 MGD)















High Growth Scenario – McQueen Branch aquifer (layer 11) 2070: Recharge increased by 20%\*

2070 (23 MGD)







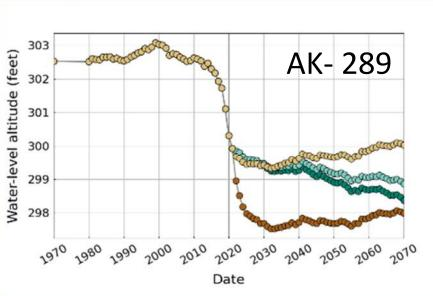


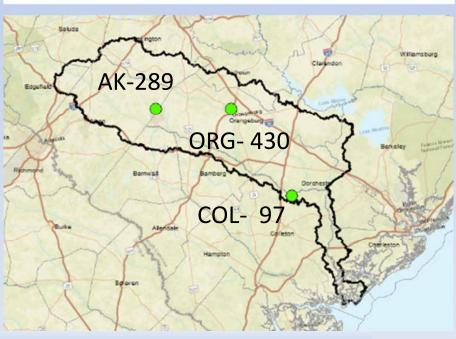


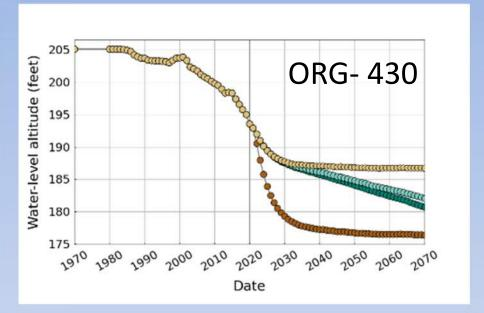
### Simulated water levels in the Gordon aquifer

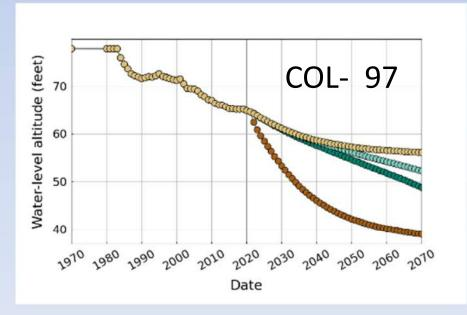
#### **EXPLANATION**

- Current
- Permitted
- Moderate Growth
- High Growth









U.S. Department of the Interior U.S. Geological Survey