## Flow-Ecology Relationships

Saluda RBC, September 20th, 2023



Drs. Luke Bower, Joe Mruzek, and Brandon Peoples

### **Biotic Index**

- People cannot be in the stream all the time
- Fish can
- Biotic indices describe an aspect of a community







Illustration credit: Virgil Beck (yellow bullhead); Ellen Edmonson & Hugh Chrisp (Northern hogsucker); and Joseph R. Tomelleri (yellowfin shiner)

#### **Biotic Index**



#### **Species Richness**



Illustration credit: Virgil Beck (yellow bullhead); Ellen Edmonson & Hugh Chrisp (Northern hogsucker); and Joseph R. Tomelleri (yellowfin shiner)

#### **Biotic Index**

#### **Tolerant species**


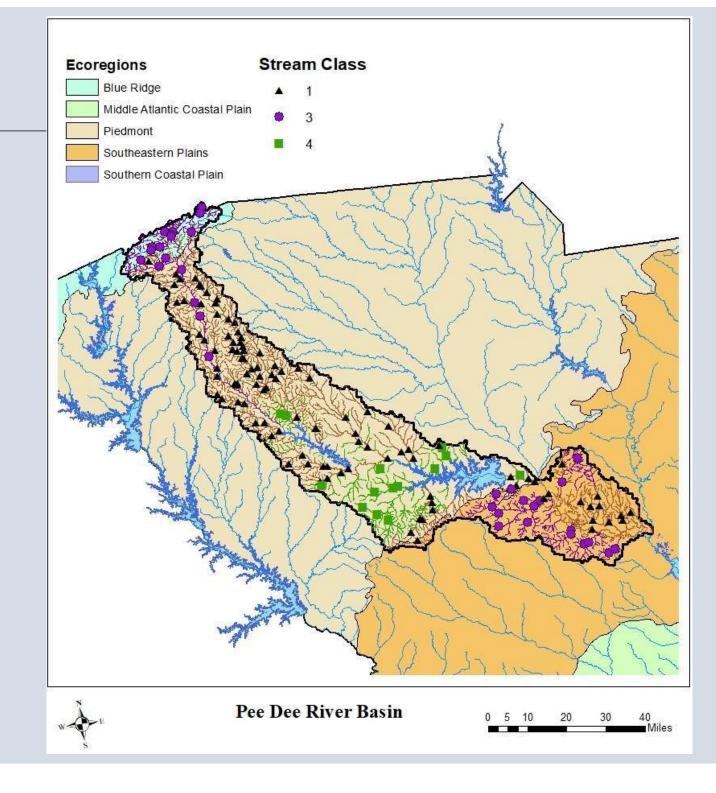


Illustration credit: Duane River (Common Carp) and Joseph R. Tomelleri (Green Sunfish)

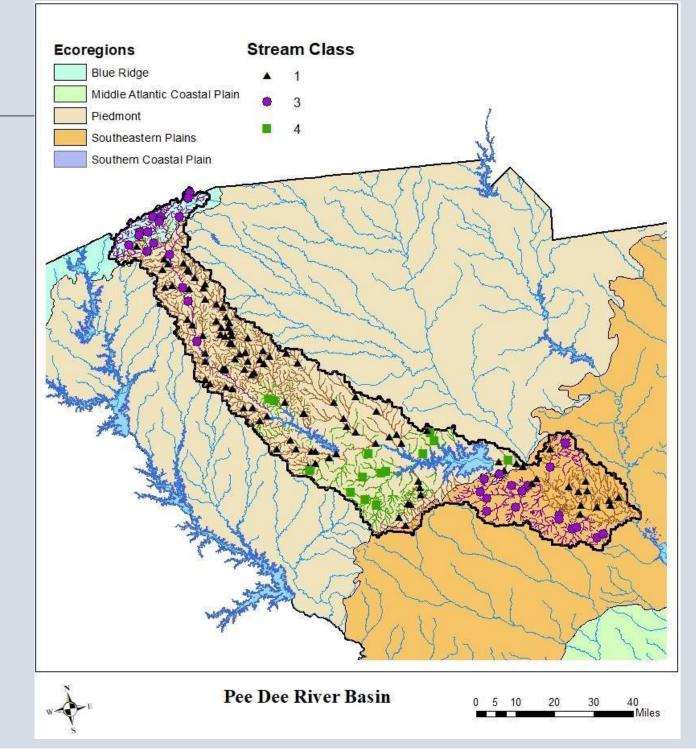
#### Ecoregions

- Blue Ridge: Mountainous
- Piedmont: Rolling hills
- Southeastern plains: Flatter, well drained sandy soils

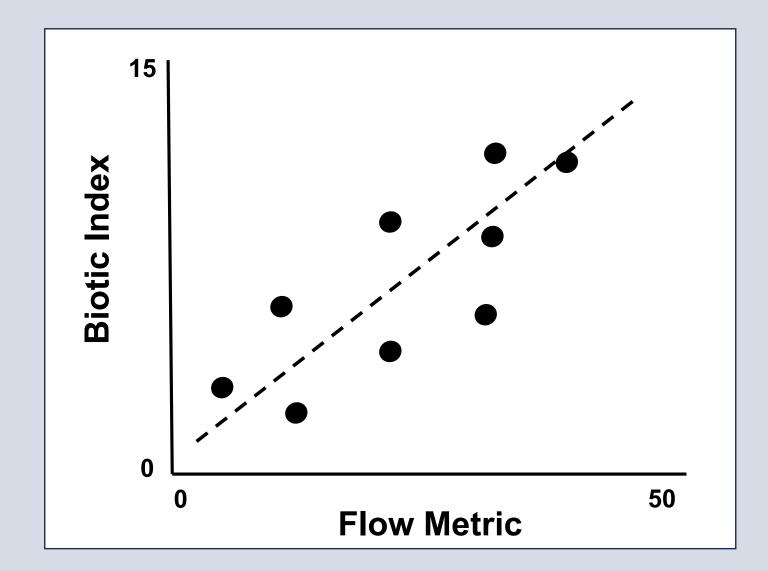


### **Stream Classes**

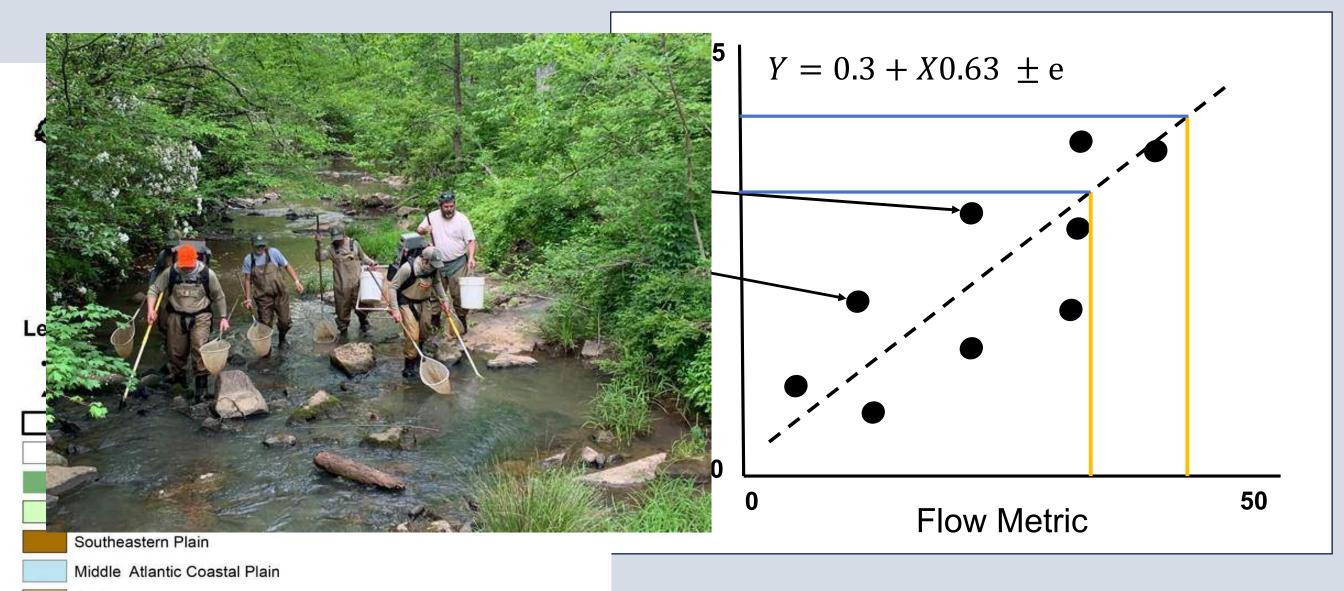
- 1: Perennial runoff: moderately stabile flow and distinct seasonal extremes
  - 3: Stable baseflow: high precipitation, sustained high baseflows, and moderately high run-off
  - 4: Perennial flashy: moderately stabile flow with high flow variability



#### Flow-ecology relationships




#### Use of the relationships



Piedmont


## **Future Planning**

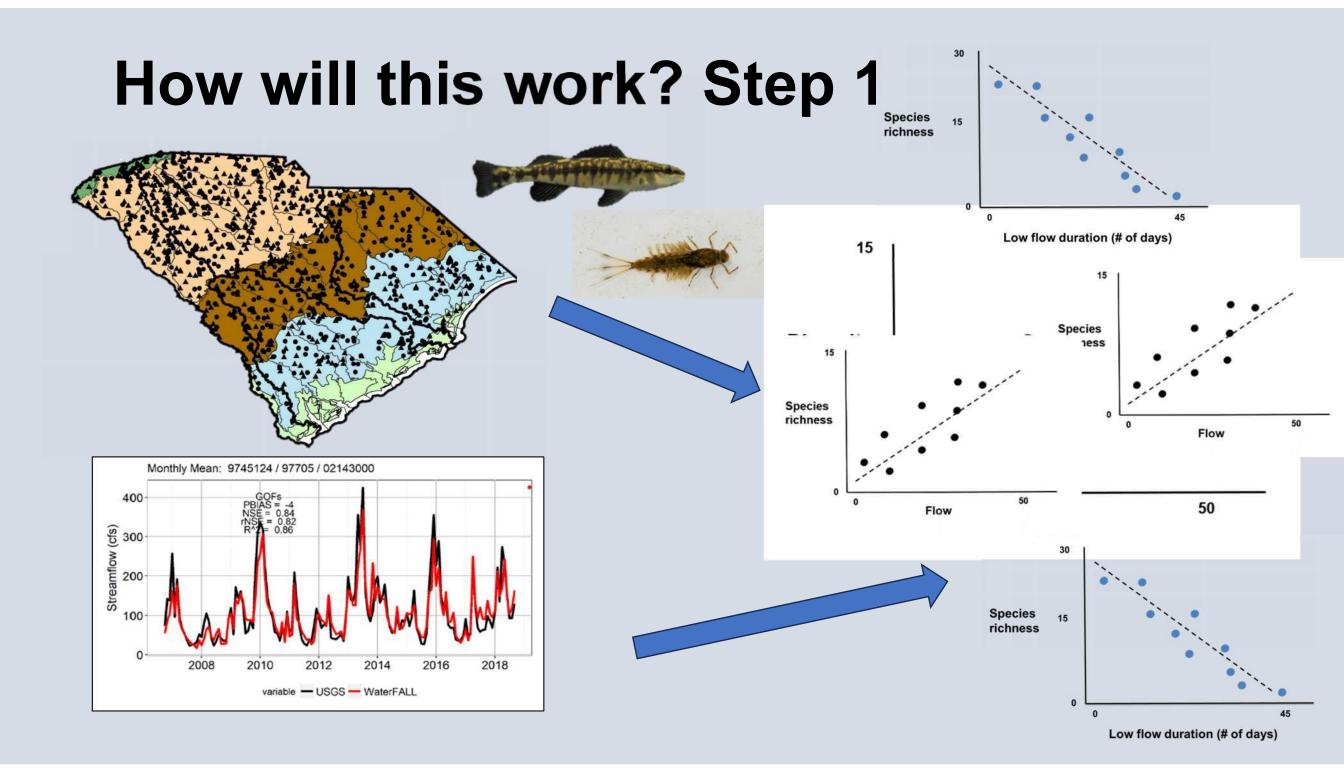
- Model future flow under 4 demand scenarios using SWAM
  - Unimpaired flow
  - Medium Development 2070
  - High Development 2070
  - Permitted and Registered ("Full") Demand 2070
- Predict changes to biotic indices based on SWAM results.



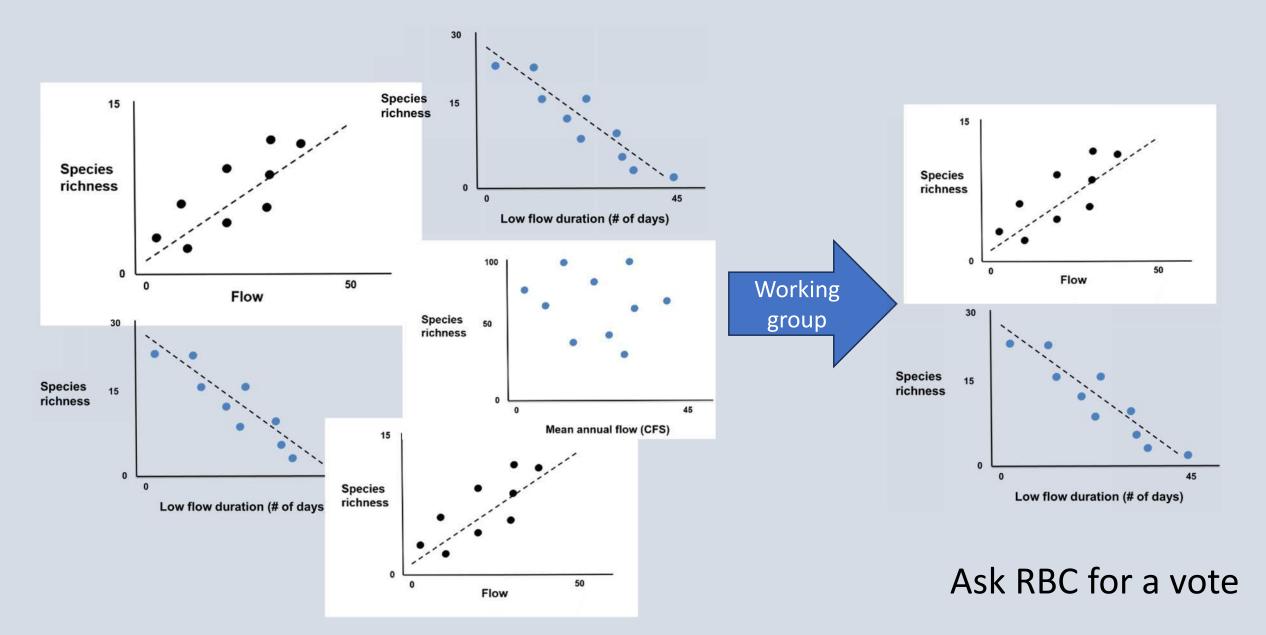
#### **Future Planning**

Consider a water use scenario with a 40% reduction in flow

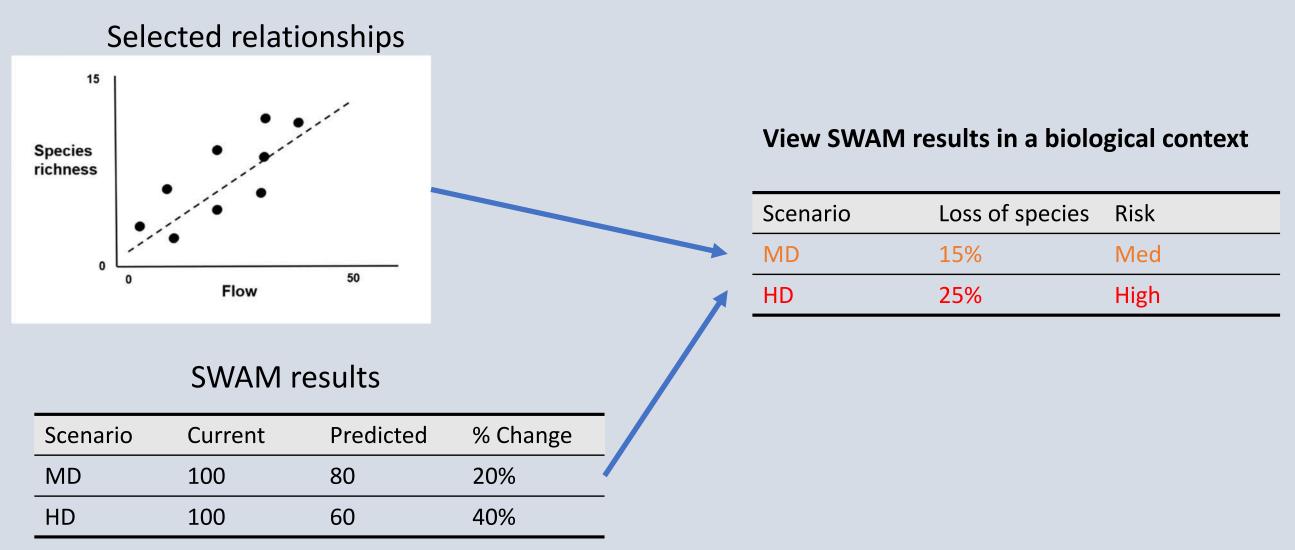




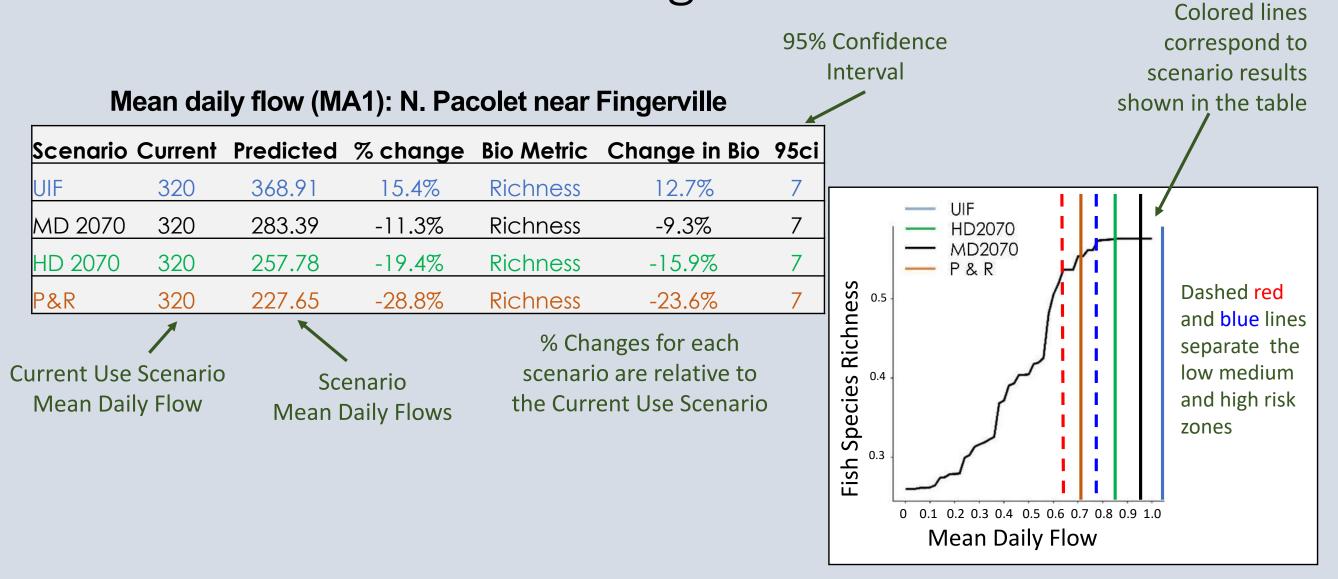
#### How will this work? Step 2



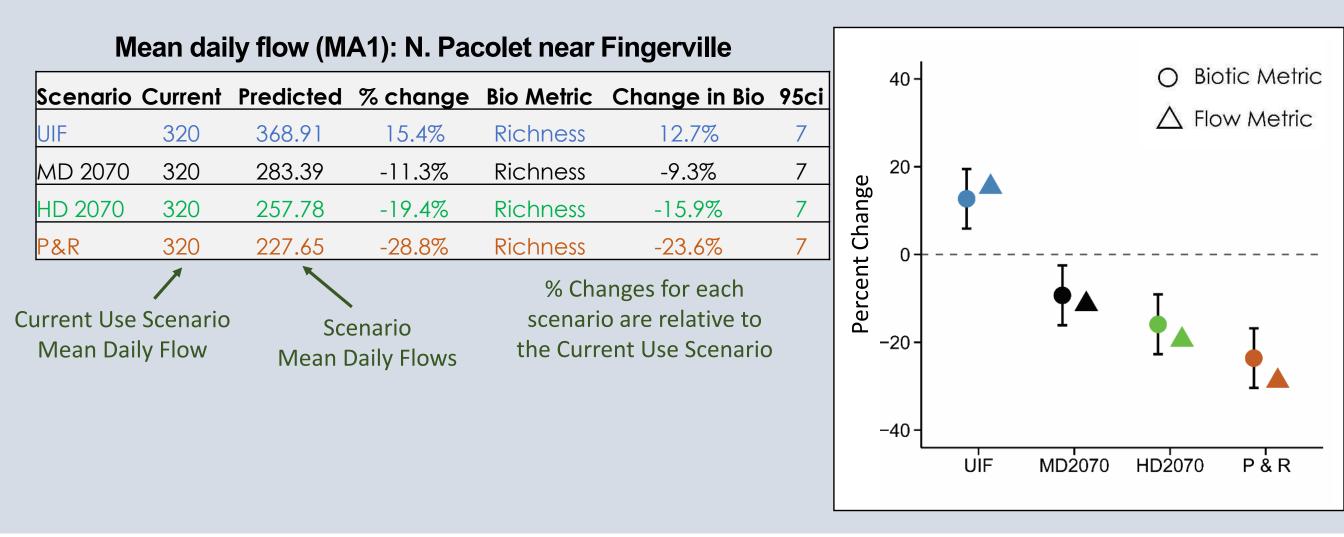
#### How will this work? Step 3



# Key to Understanding the Results of the Surface Water Modeling Scenarios:



# Key to Understanding the Results of the Surface Water Modeling Scenarios:



## Some implications of this work

#### **Expected results: richness**

- 95 species collected at 29 sites in Saluda river basin
- Average 12 species per site
- Max 20 species per site



Redbreast sunfish



#### Notchlip redhorse



Fieryblack Shiner



Margined Madtom



#### Rosyside Dace

#### **Expected results: richness**

- Up to XX% biodiversity loss in some streams at full allocation
- Replacement by common generalists & invasives





#### White sucker



Eastern mosquitofish



Yellow Bullhead

#### SWAP-listed fishes in Saluda River basin





Thinlip Chub

Santee Chub



**Carolina Darter** 



**Greenfin Shiner** 



**Seagreen Darter** 



**Fieryblack Shiner** 



**Highback Chub** 



**Carolina Fantail Darter** 



Eastern Brook Trout

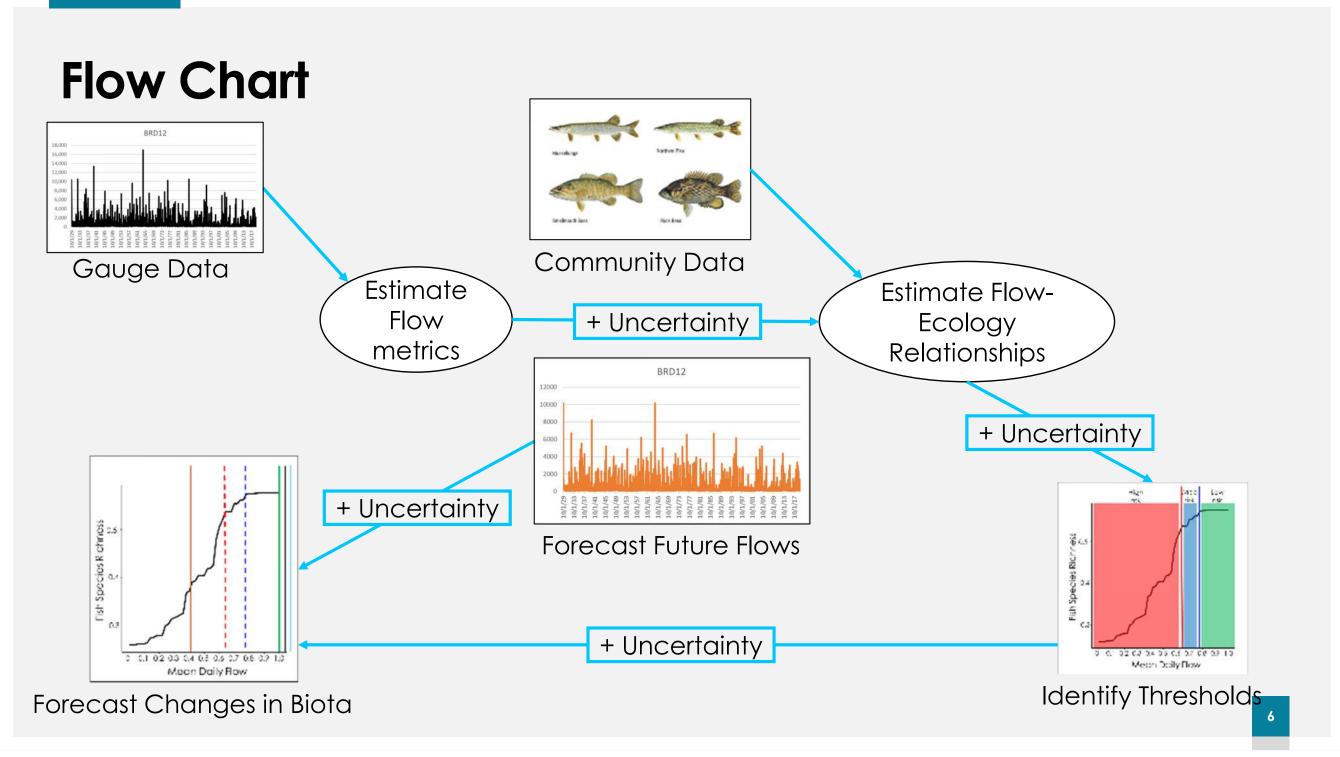
All photos from ncfishes.com

#### What this info <u>is</u>

- Guidances based on best available data and analysis tools
- Based on models with compounding statistical uncertainty

#### What this info <u>is not</u>

- Arbitrary recommendations from 'expert advice'
- Perfect.
- More data = less uncertainty
- Changing climate & land cover = more uncertanty



#### What this info <u>is</u>

- Guidances based on best available data and analysis tools
- Based on models with compounding statistical uncertainty
- Representative of overall (30-year) flow regime characteristics

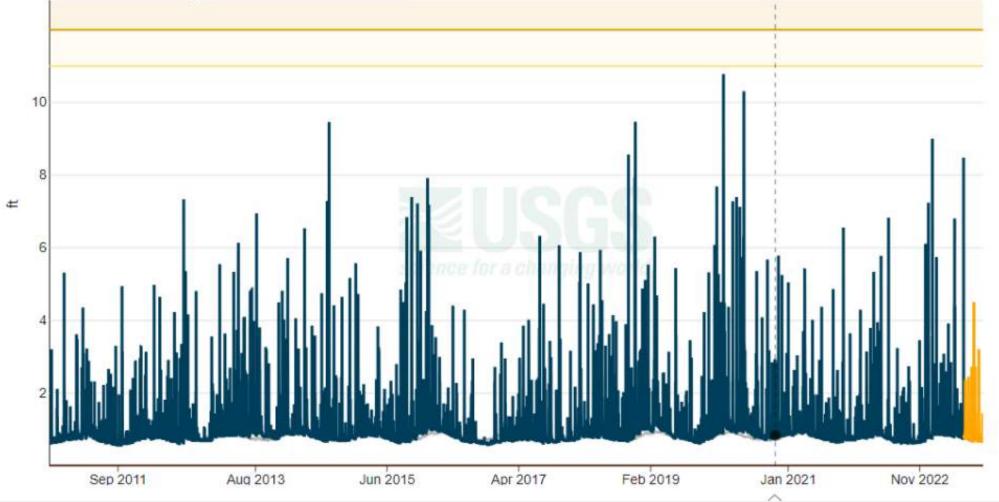
#### What this info <u>is not</u>

- Arbitrary recommendations from 'expert advice'
- Perfect.
- More data = less uncertainty
- Changing climate & land cover = more uncertanty
- One-time withdrawal thresholds

#### Reedy River Near Greenville, SC - 02164000

September 18, 2010 - September 18, 2023 Gage height, feet





#### What this info <u>is</u>

- Guidances based on best available data and analysis tools
- Based on models with compounding statistical uncertainty
- Representative of overall (30-year) flow regime characteristics
- Applicable to streams and small rivers (~86% of all SC waters)
- Relationships between organisms and flow

#### What this info <u>is not</u>

- Arbitrary recommendations from 'expert advice'
- Perfect.
- More data = less uncertainty
- Changing climate & land cover = more uncertanty
- One-time withdrawal thresholds

- Applicable to large rivers and reservoirs
- Parsing out other factors that affect organisms
- Land use affects flow, etc.

# Questions