

South Carolina Department of Health and Environmental Control

Safe Yield Workgroup

Meeting #1



Agenda

- 10:00-Welcome
- 10:10-Overview of the Goal of Meetings
- 10:20-Workgroup Introductions
- 10:35-Overview of other Southeastern States
- 10:50-Law and Regulation Summary and Current Safe Yield Calculation
- 11:05-Examples of Alternative Calculations
- 11:15-Discussion
- 11:50-Meeting #2 Agenda
- 11:55-Closing Remarks



dhec South Carolina Department of Health and Environmental Control

PLANNING



- ASSESSMENT – - RESOURCE MANAGEMENT-- DEMAND FORECASTING -

Informed WATER POLICY

REGULATION



- GROUNDWATER AND SURFACE WATER PERMITTING -
 - DESIGNATION AND MANAGEMENT OF CAPACITY USE AREAS-
- STAKEHOLDER EDUCATION, TRAINING
 AND ENGAGEMENT-

SCIENCE



- RESEARCH -
- MODELING -
- TOOL DEVELOPMENT -
- PUBLIC ENGAGEMENT -
- TRAINING AND EDUCATION -



Assumption: The responsible management of South Carolina's water resources is beyond the scope of any single agency or organization and requires cooperation and shared responsibility amongst all agencies and water users



















CDM Smith

PLANNING



- ASSESSMENT -- RESOURCE MANAGEMENT-- DEMAND FORECASTING -



Informed

GreenvilleWater





- **GROUNDWATER AND SURFACE WATER PERMITTING-**
 - DESIGNATION AND MANAGEMENT OF **CAPACITY USE AREAS-**
- STAKEHOLDER EDUCATION, TRAINING AND ENGAGEMENT-













- RESEARCH -
- MODELING -
- TOOL DEVELOPMENT -
- PUBLIC ENGAGEMENT -
- TRAINING AND EDUCATION -



















SOUTH CAROLINA **GROUND WATER** ASSOCIATION

US Army Corps of Engineers







Workgroup Topic

Permit Duration

Exemptions

Hierarchy of Use

Safe Yield Calculation in R61 -119

Inter -basin Transfers

Grandfathered Permits

Minimum Instream Flow Values

Public Participation Requirements



Goal

To evaluate how safe yield is currently calculated and to examine possible alternative calculations that the Department should consider.

* Any changes to the Safe Yield Calculation would require a regulation change (Separate Process)



Workgroup Timeline

January 21 Workgroup Kick Off

February 18 Evaluation of Alternative Calculations

March 17 Evaluation of Alternative Calculations

April 14 Discussion - Wrap Up

May 15 Summary Report



Introductions

Who are you?

What organization are you with?

Why are you here?



Surface Water Permitting Requirements in the Southeast



States Researched

- Alabama
- Georgia
- Kentucky
- Maryland

- Mississippi
- North Carolina
- Tennessee
- Virginia



South Carolina Department of Health and Environmental Control Healthy People. Healthy Communities.

Alabama





Alabama

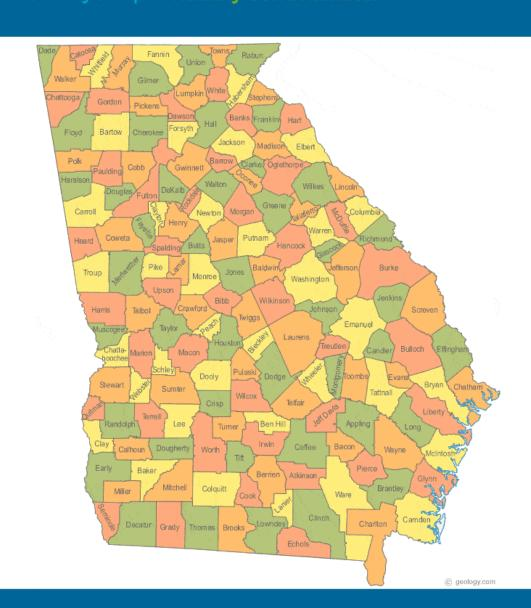
- Based on user having capacity of at least 100,000 gal/day to register with Office of Water resources
- Must submit a declaration of beneficial use

- No fees
- 10 year permit duration
- Annual water use reporting



South Carolina Department of Health and Environmental Control Healthy People. Healthy Communities.

Georgia





Georgia

- MIF: 7Q10 or inflow, whichever is lower
- "non-depletable flow": that instream flow consisting of the 7Q10 flow plus an additional flow needed to ensure the availability of water to downstream users...is normally calculated by adding the 7Q10 flow to the downstream withdrawal, using the drainage area ratio method
- \$50 fee for car washing facilities; otherwise no fee
- 10 year permit duration
- No limit on ag except 25 years in Flint Basin
- Permit for those using more than 100,000 gal/day (monthly average)
- Annual reporting



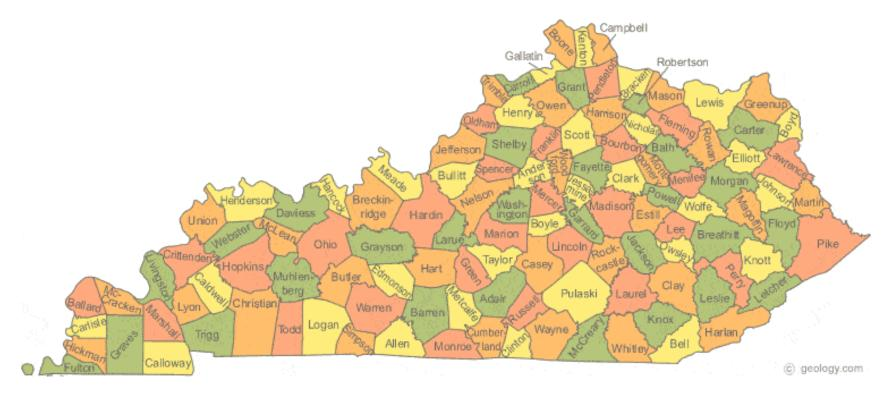
Georgia (Cont.)

- Monthly 7Q10 Min Flow
 - Required to release lesser of monthly 7Q10 or inflow into the reservoir
- Site-Specific Instream Flow Study
 - Applicant may perform instream flow study to determine minimum flow conditions that must be met for habitat protection
- Mean Annual Flow
 - 30% Mean Annual Average Flow (direct withdrawal) required to allow lesser of 30% of mean annual flow of stream or inflow to pass intake
 - 30/60/40% MAF (water supply res) required to release from reservoir the lesser of 30% of MAF or inflow during July -Nov, 60% during Jan Apr, and 40% during May, June, Dec

South Carolina Department of Health and Environmental Control

Healthy People. Healthy Communities.

Kentucky





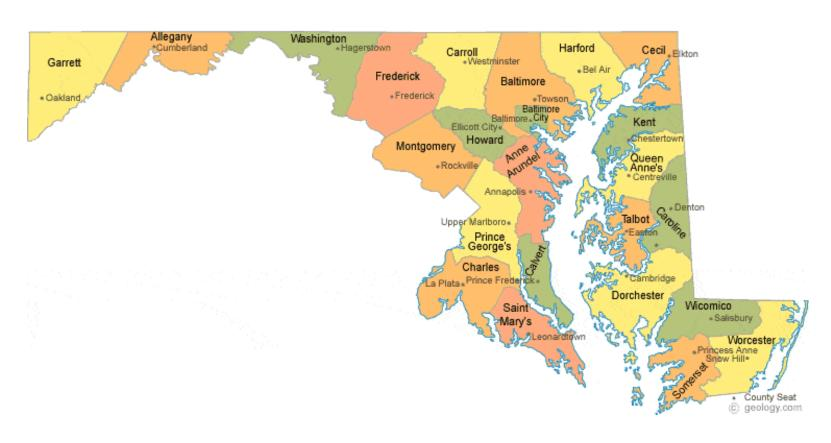
Kentucky

- Permit using more than 10,000 gal/day, none for ag
- 7Q10 is default MIF, but will have greater flow restriction based on downstream users and aquatic habitat
- For permit limit: average monthly flow for each month, then 10% of the lowest month must be available
- No fees through the Energy and Environment Cabinet. but the Kentucky River Authority requires a fee of \$0.028/1,000 gallons of water withdrawn for Tier 1(net withdrawal) and \$0.22/1,000 gallons for Tier 2 for those withdrawing from the Kentucky River **Drainage Basin**
- No permit duration

South Carolina Department of Health and Environmental Control

Healthy People. Healthy Communities.

Maryland





Maryland

- All have permits except ag<10,000 gal/day
- Permits have MIFs that have been calculated for the stretch of water they are on
- Ag- use single flow by value
 just the 7Q10

- No fees
- Permit duration max: 12 years, subject to review every 3 years
- New non ag, use "Maryland Method" -2-4 values, are generally the 85 th percentile flow at point of withdrawal



South Carolina Department of Health and Environmental Control Healthy People. Healthy Communities.

Mississippi





Mississippi

- 7Q10 is threshold for MIF
- Everything in excess of 7Q10 is available for permitting, but the state has discretion
- Cannot withdraw water that will cause it to fall below established MIF

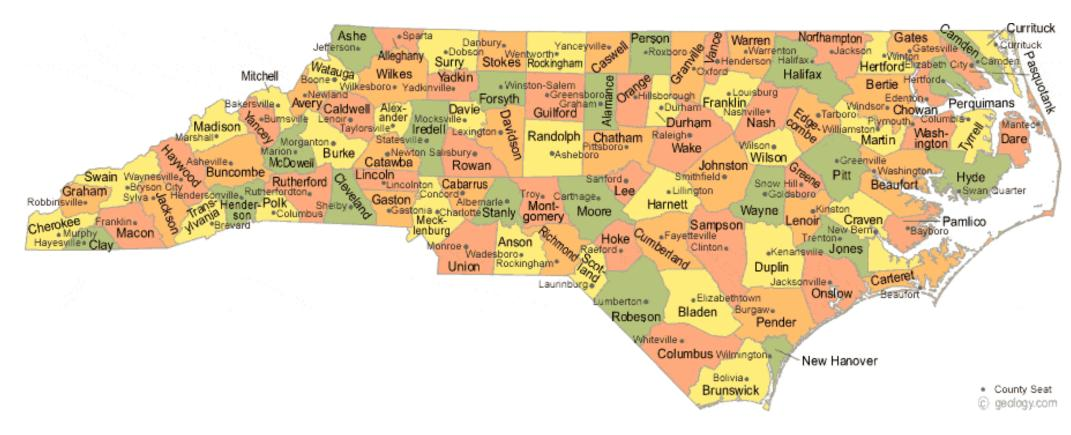
- \$10 fees per application
- 10 year permit duration



South Carolina Department of Health and Environmental Control

Healthy People. Healthy Communities.

North Carolina





North Carolina

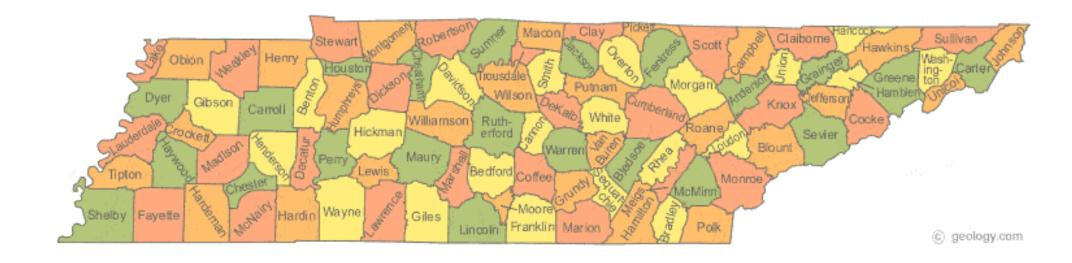
- No surface water program, but supposedly withdrawals greater than 20% of annual 7Q10 require site -specific instream flow -study
- New Non -Ag- \$50

- Non-Ag >100,000 gal/day
- Non-Ag transfers > 100,000 gal/day between basins
- Ag > 1,000,000 gal/day
- Ag transfers >1,000,000 gal/day between basins
- Must be updated every 5 years

South Carolina Department of Health and Environmental Control

Healthy People. Healthy Communities.

Tennessee





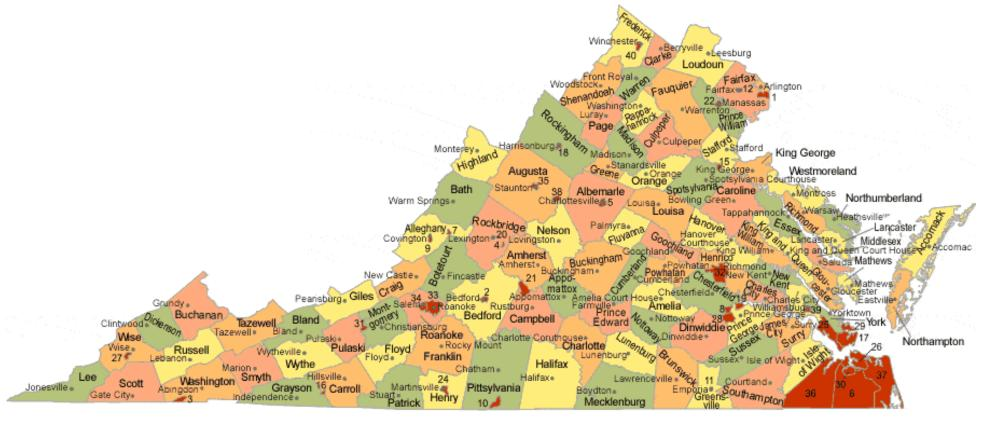
Tennessee

- Only registrations for non -ag over 10,000 gal/day
- Unless an interbasin transfer, no withdrawal limits

- No fee
- One year registration duration
- Annual water use reporting

South Carolina Department of Health and Environmental Control Healthy People. Healthy Communities.

Virginia





Virginia

- All need permits if using over 10,000 gal/day if non tidal waters, over 2 million gal/day if tidal water
- Program places max daily, month, and annual limits on withdrawal volumes with site-specific MIF requirements

- Application fees range from \$10,000-\$35,000 (none for ag)
- Ag users report if using over 1 million gal/month non tidal (6 million in tidal), all others report
- 15 year permit durations for all users



Surface Water Permitting in SC

 June 7, 2010- The Surface Water Permitting, Withdrawal, and Reporting Act, approved by the General Assembly

January 1, 2011-Act Became Effective

• June 22, 2012 • Regulation R.61-119 approved by Legislature



Surface Water Regulatory Requirements

Permits

- Safe Yield evaluation required
- Reasonable use evaluation
- Min in -stream flow evaluation
- Drought contingency plan
- Public Notice
- Permit with expiration
- Application and annual fee (per intake)

Grandfathered Permits

- Permit with expiration
- Contingency plan (water conservation only)
- Annual fee (per intake)

Registrations

Safe Yield evaluation required



"Safe yield"

means the amount of water available for withdrawal from a particular surface water source in excess of the minimum instream flow or minimum water level for that surface water source. Safe yield is determined by comparing the natural and artificial replenishment of the surface water to the existing or planned consumptive and nonconsumptive uses.

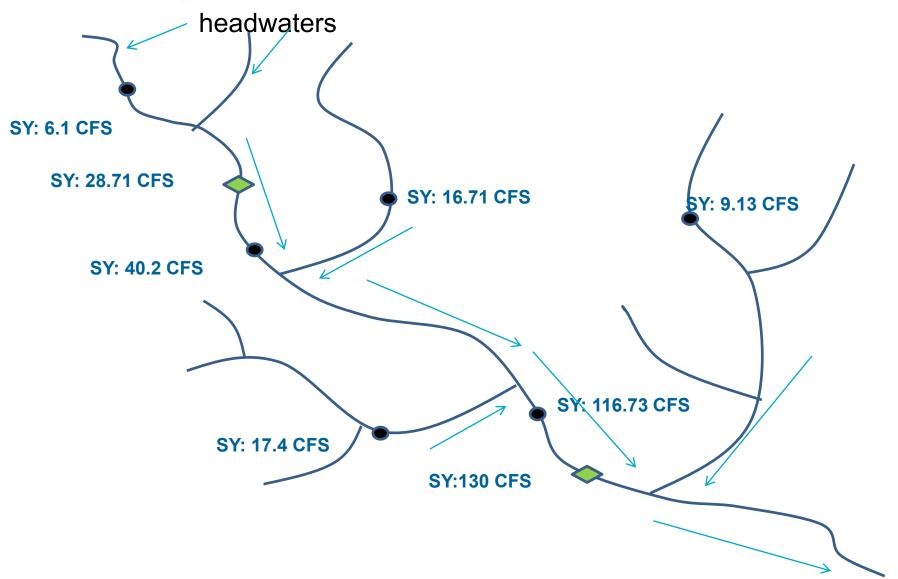


Safe Yield

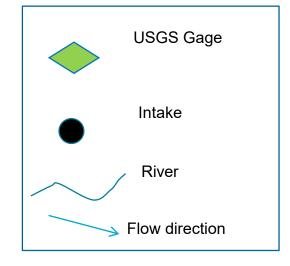
- The calculation of safe yield (legally available water for withdrawal) is the same for a permit or agricultural registration
- Applies only to the **point of withdrawal**, is **not** a basin value and does **not** apply upstream or downstream of the withdrawal point
- Is a **volume** of water that can be legally permitted for withdrawal, permits are issued in Millions of Gallons per Month
- Not to be confused with minimum instream flows
- Is a limit on what can be permitted for withdrawal and is adjusted to account for other users
- Drought Act (DNR) will rule in extreme water shortages



dhec South Carolina Department of Health and Environmental Control



Typical river system showing the safe yield (SY) increasing as you move down stream from the headwaters.





"Minimum instream flow"

means the flow that provides an adequate supply of water at the surface water withdrawal point to maintain the biological, chemical, and physical integrity of the stream taking into account the needs of downstream users, recreation, and navigation and that flow is set at forty percent of the mean annual daily flow for the months of January, February, March, and April; thirty percent of the mean annual daily flow for the months of May, June, and December; and twenty percent of the mean annual daily flow for the months of July through November for surface water withdrawers as described in Section 49-4-150(A)(1).

South Carolina Department of Health and Environmental Control

For surface water withdrawal points located on a surface water segment downstream of and influenced by a licensed or otherwise flow controlled impoundment, "minimum instream flow" means the flow that provides an adequate supply of water at the surface water withdrawal point to maintain the biological, chemical, and physical integrity of the stream taking into account the needs of downstream users, recreation, and navigation and that flow is set in Section 49-4-150(A)(3).



How is Safe Yield Calculated in R61 - 119?

- For withdrawals in a stream segment not influenced by a licensed or otherwise flow controlled impoundment
- For withdrawals located on a stream segment materially influenced by a licensed or otherwise flow controlled impoundment
- For withdrawals from a licensed or otherwise flow controlled impoundment
- For withdrawals from an impoundment that is not considered a licensed or otherwise flow controlled impoundment under this regulation



For withdrawals in a stream segment not influenced by a licensed or otherwise flow controlled impoundment

the safe yield is calculated as the difference between the mean annual daily flow and twenty (20) percent of mean annual daily flow at the withdrawal point, taking into consideration natural and artificial replenishment of the surface water and affected downstream withdrawals.



For withdrawals located on a stream segment materially influenced by a licensed or otherwise flow controlled impoundment

the safe yield is calculated as the difference between mean annual daily flow and the lowest designated flow in the license specified for normal conditions (non - drought), taking into consideration natural and artificial replenishment of the surface water and affected downstream withdrawals and natural attenuation of the stream flow between the licensed or otherwise flow controlled impoundment and the surface water withdrawal point.



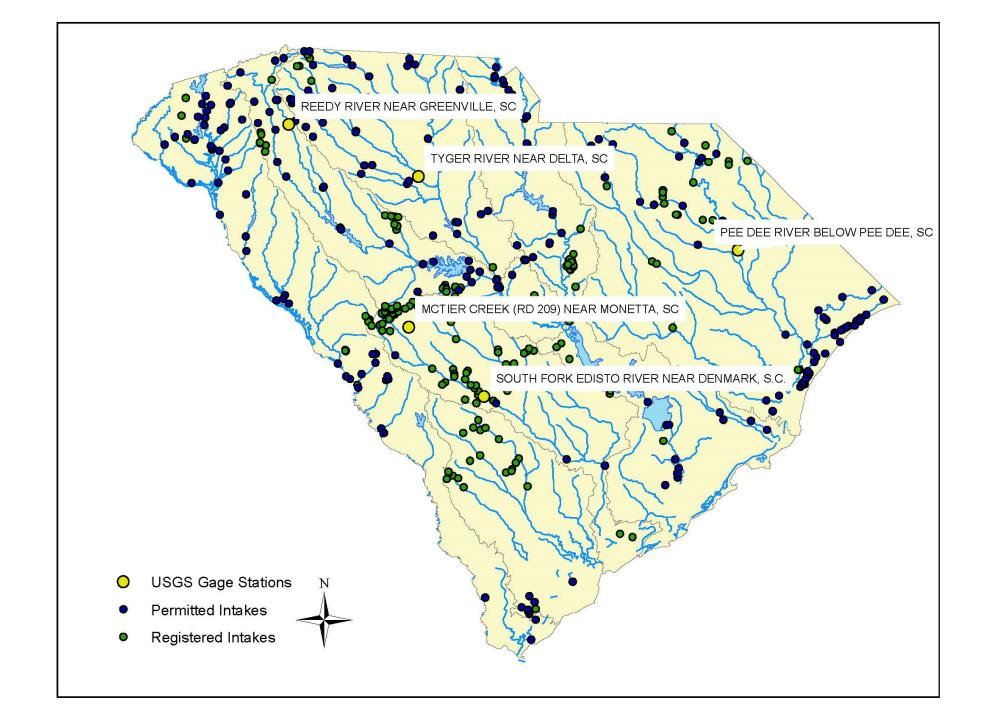
For withdrawals from a licensed or otherwise flow controlled impoundment

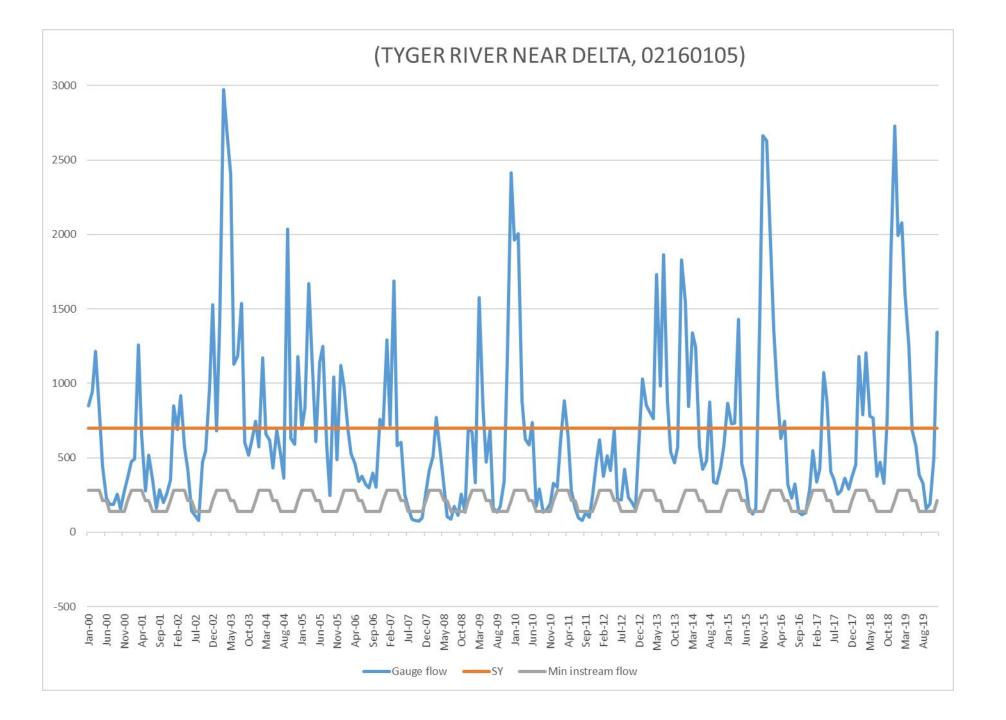
safe yield is calculated as the maximum amount that would not cause a reservoir water level to drop below its minimum water level or to be able to release the lowest minimum flow specified in the license for that impoundment as issued by the appropriate governmental agency.

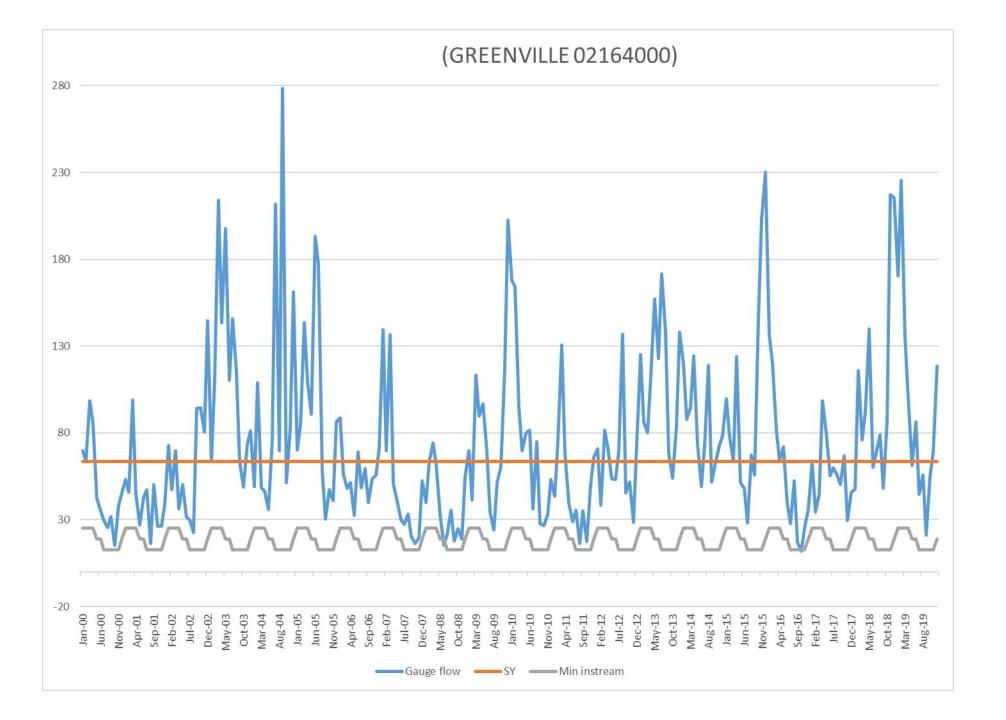


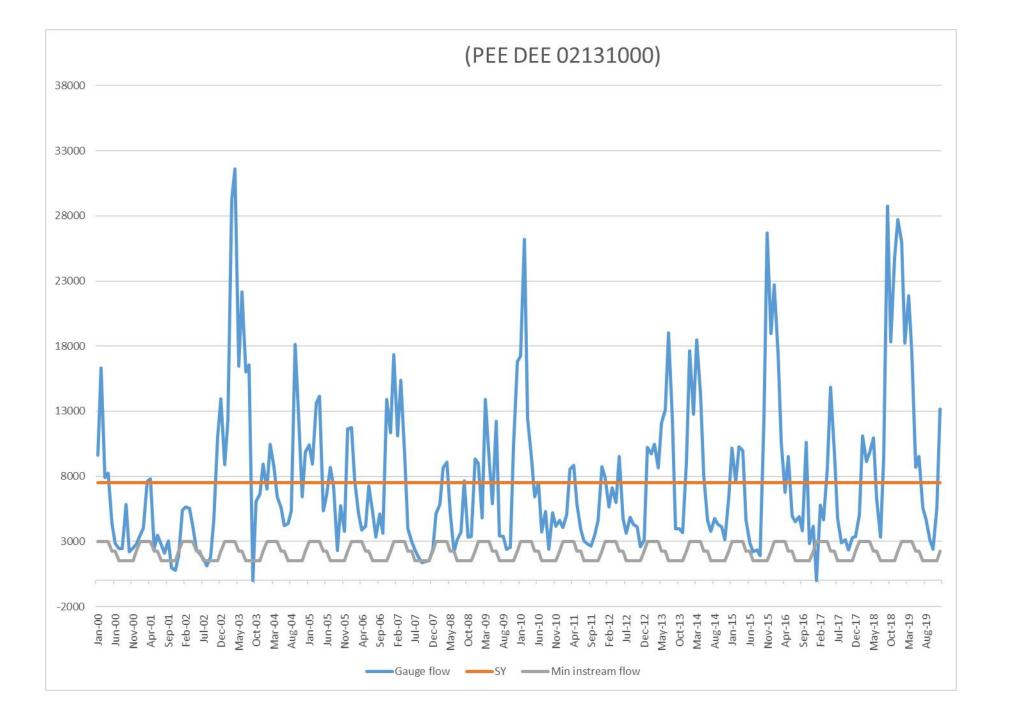
For withdrawals from an impoundment that is not considered a licensed or otherwise flow controlled impoundment under this regulation

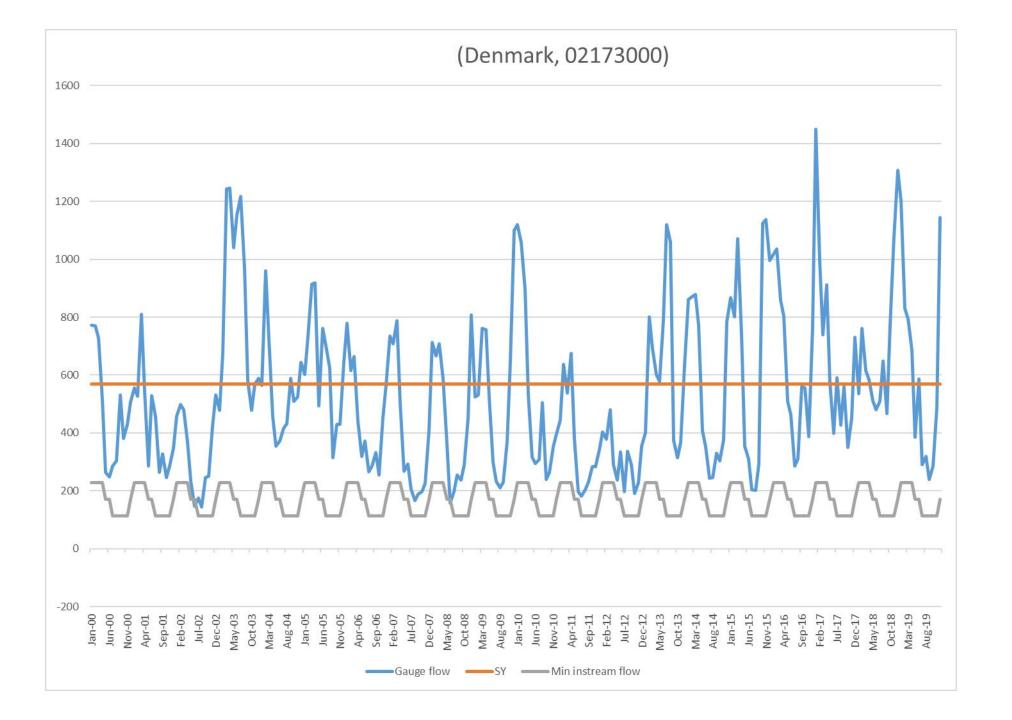
the safe yield is calculated as the maximum amount that would not cause the impoundment water level to drop below its minimum water level as established by the Department with input from the applicant and the owner(s) and operator(s) of the impoundment consistent with E.3.i(C)(2) above.

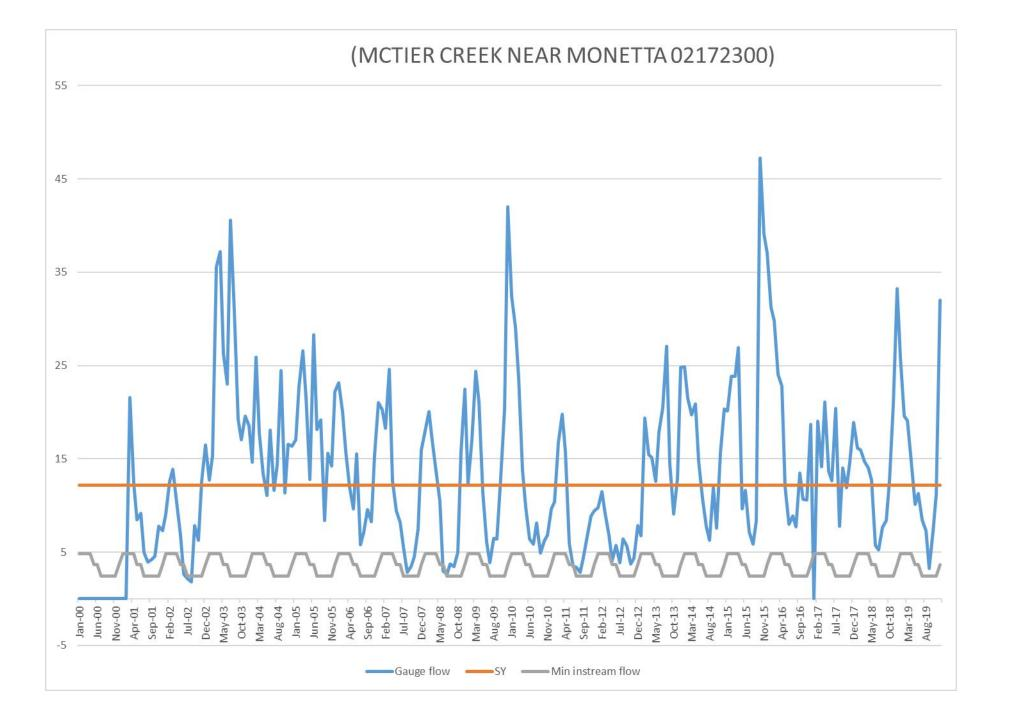








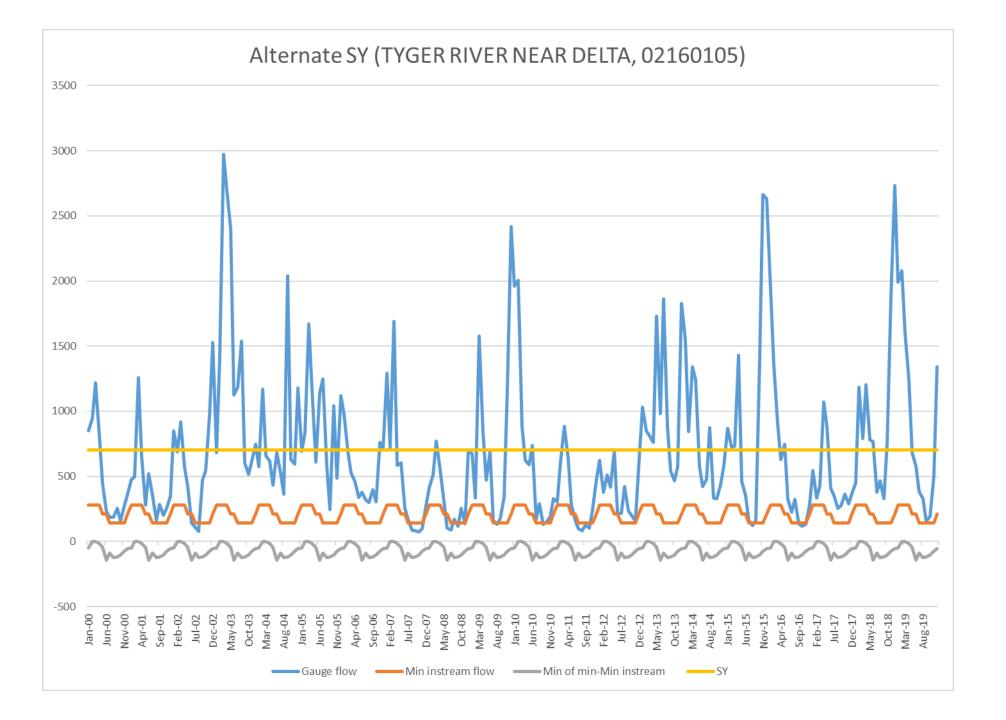


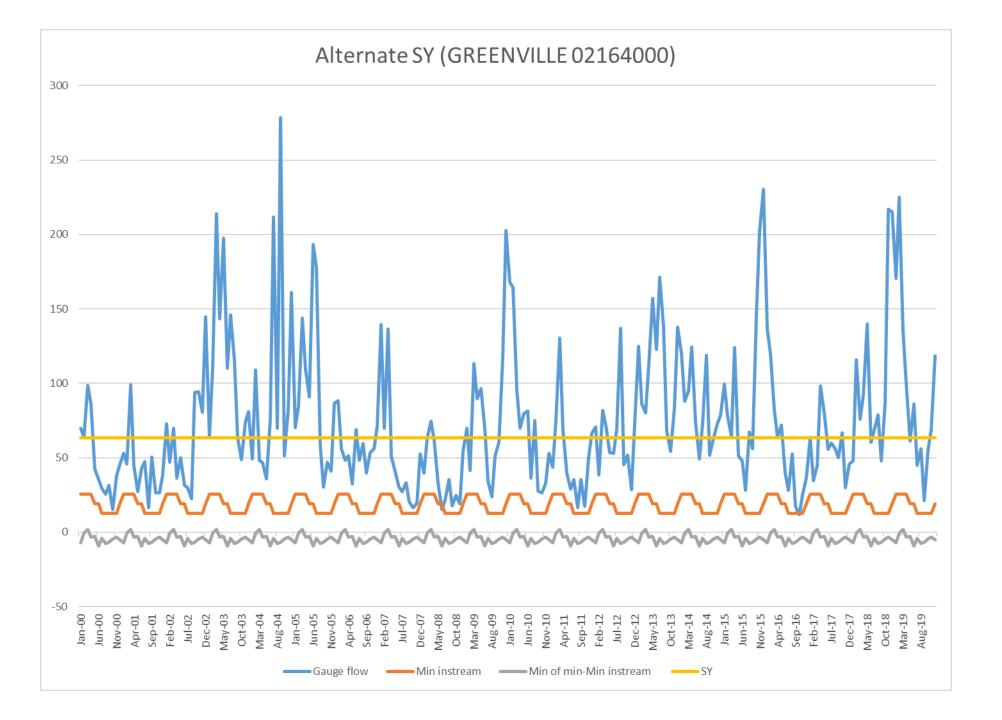


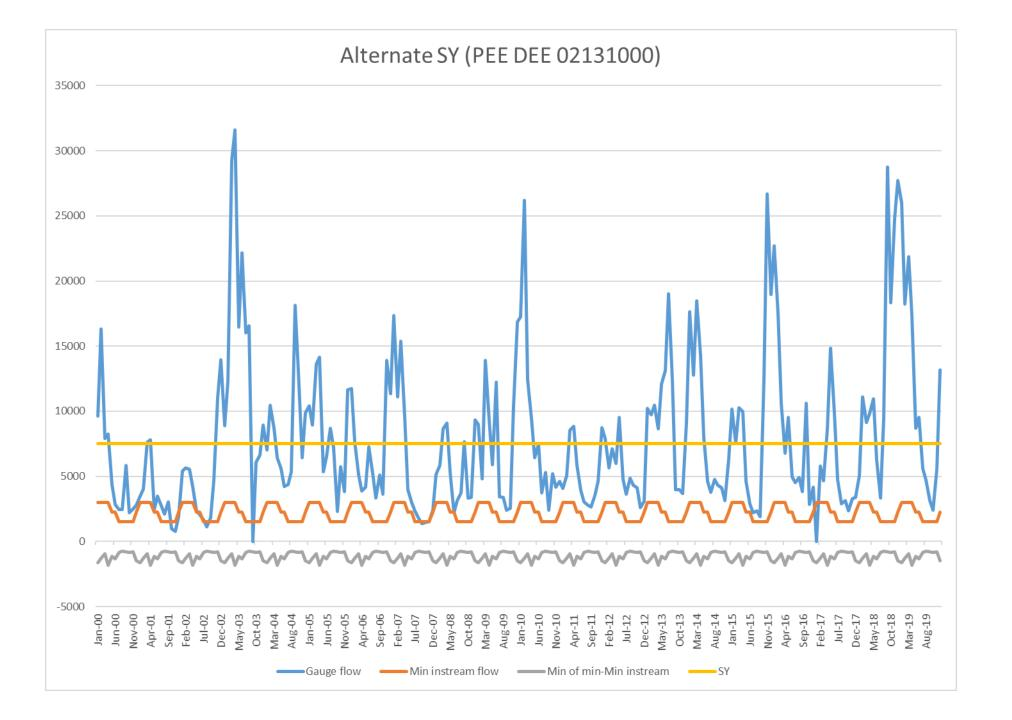


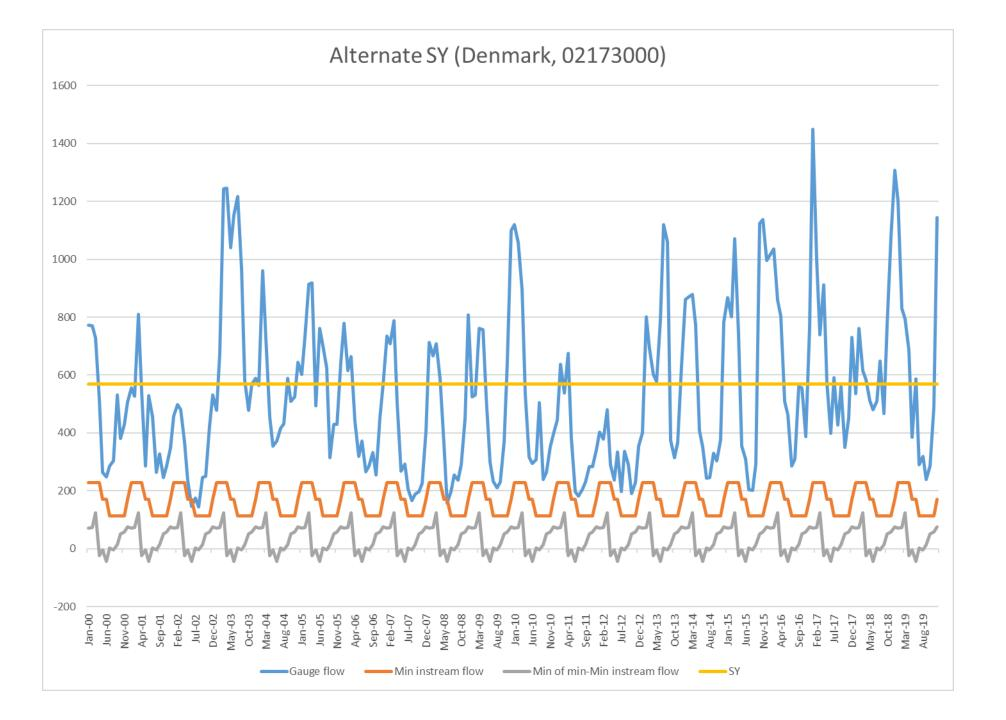
Possible Alternative SY Calculations

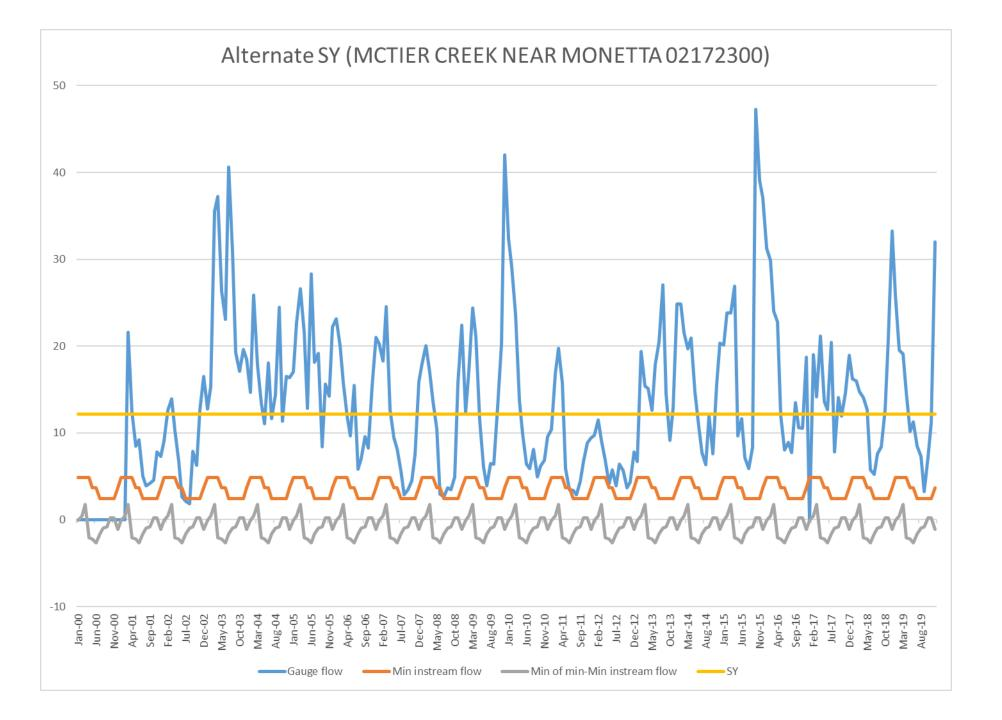
- Minimum Monthly Flow Minimum Instream Flow
- Mean Monthly Flow Minimum Instream Flow
- Median Monthly Flow Minimum Instream Flow

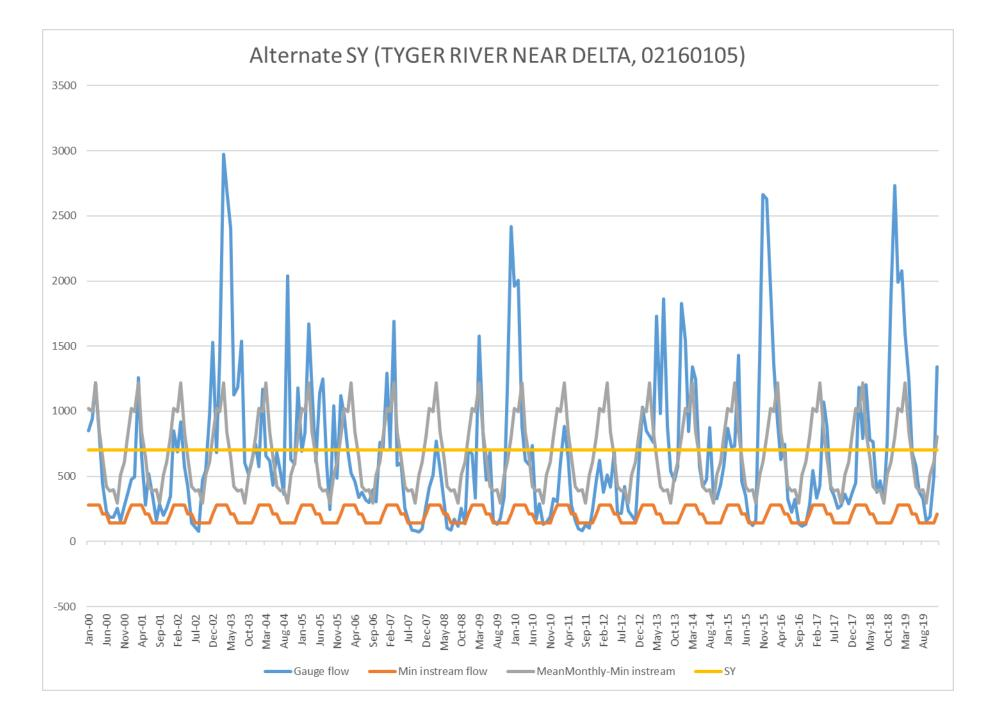


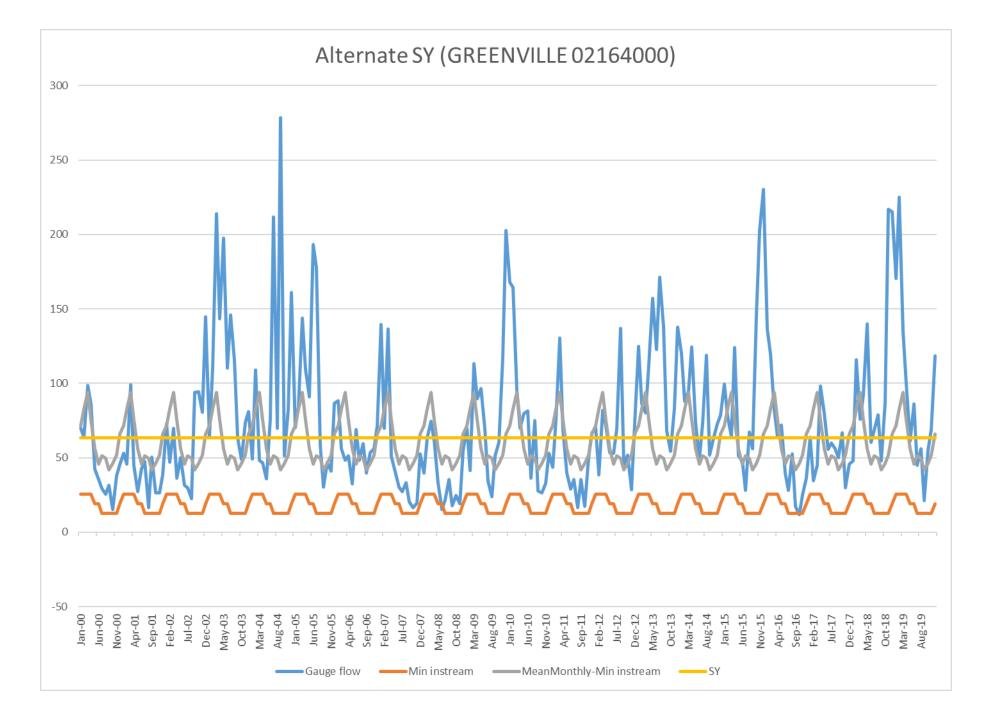


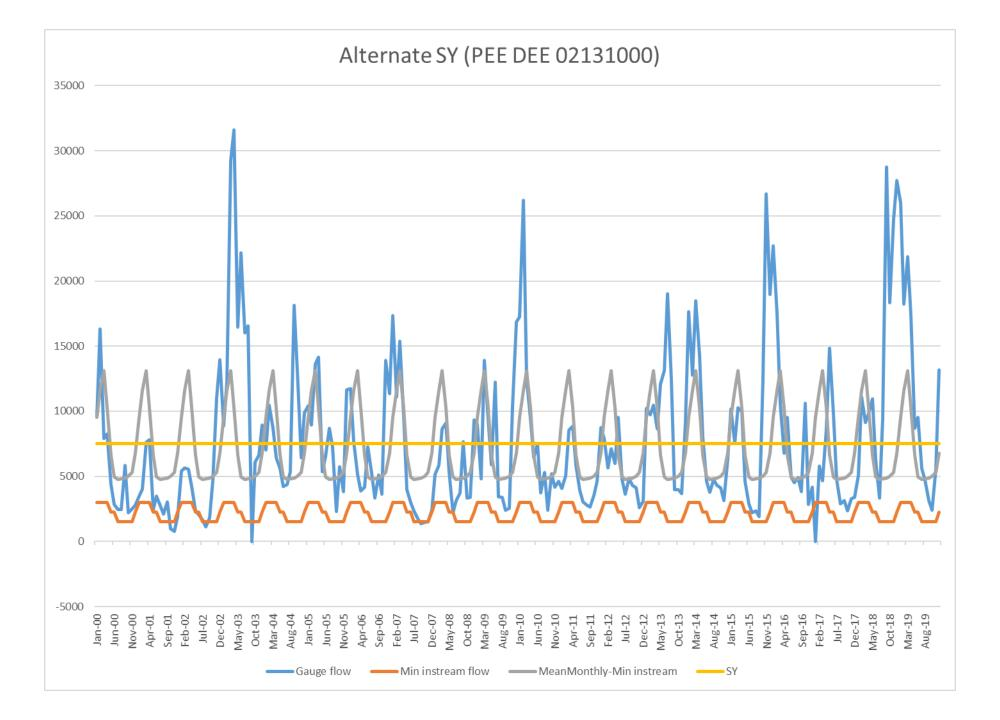


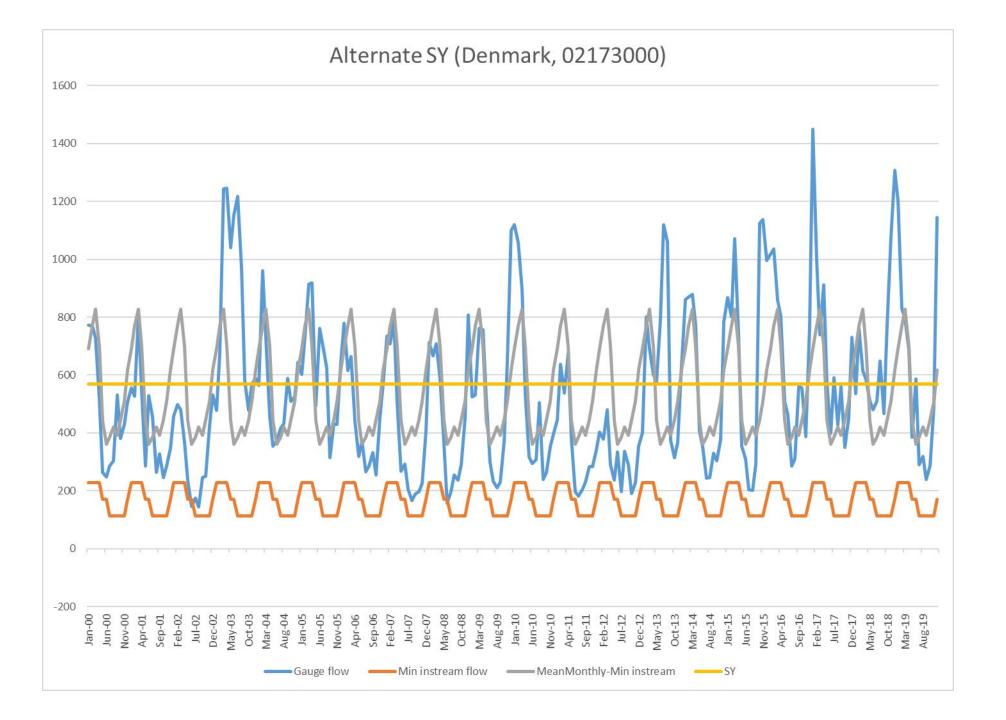


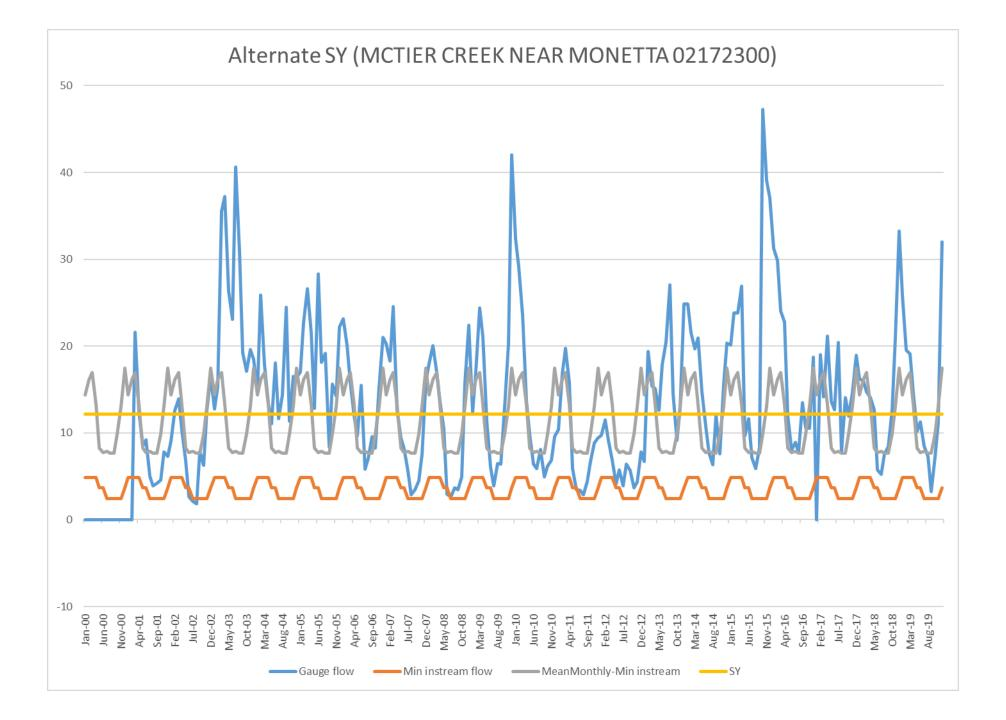


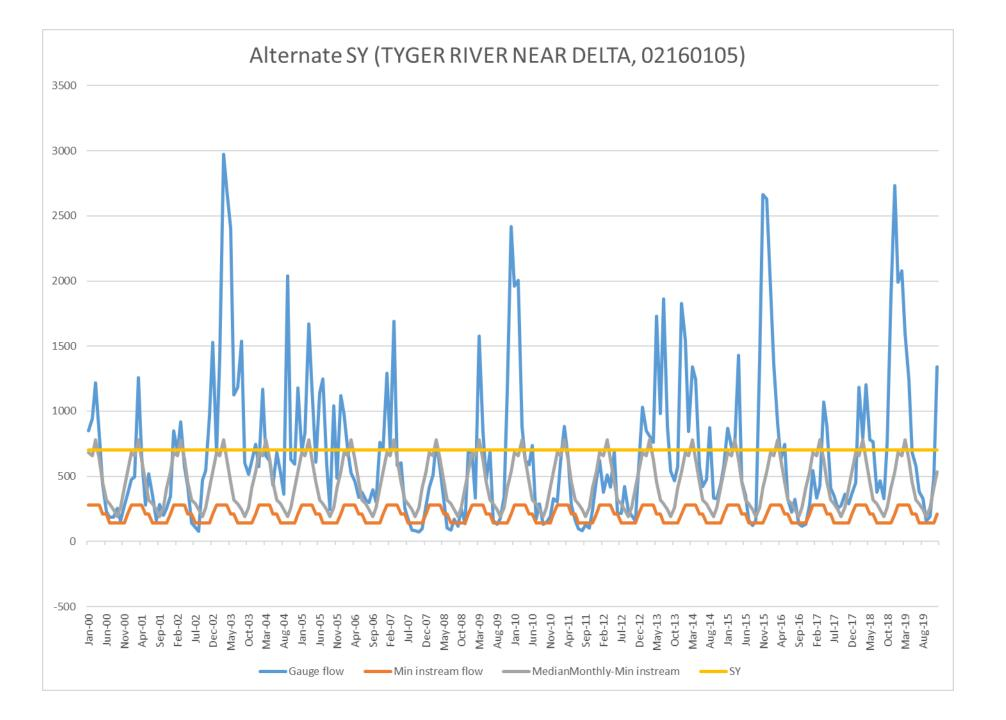


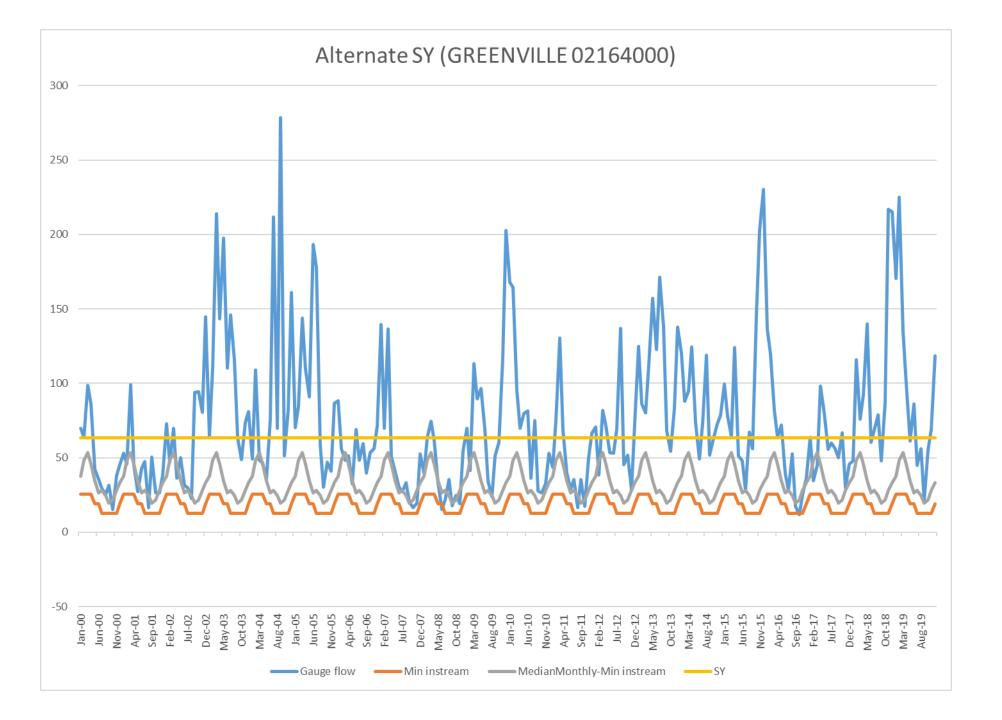


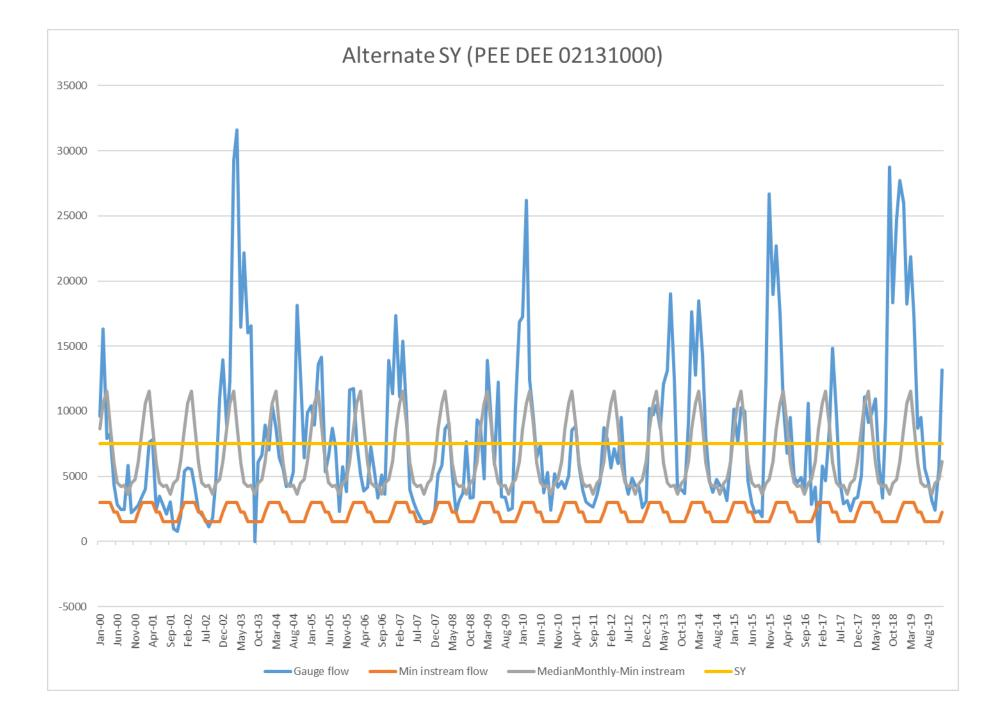


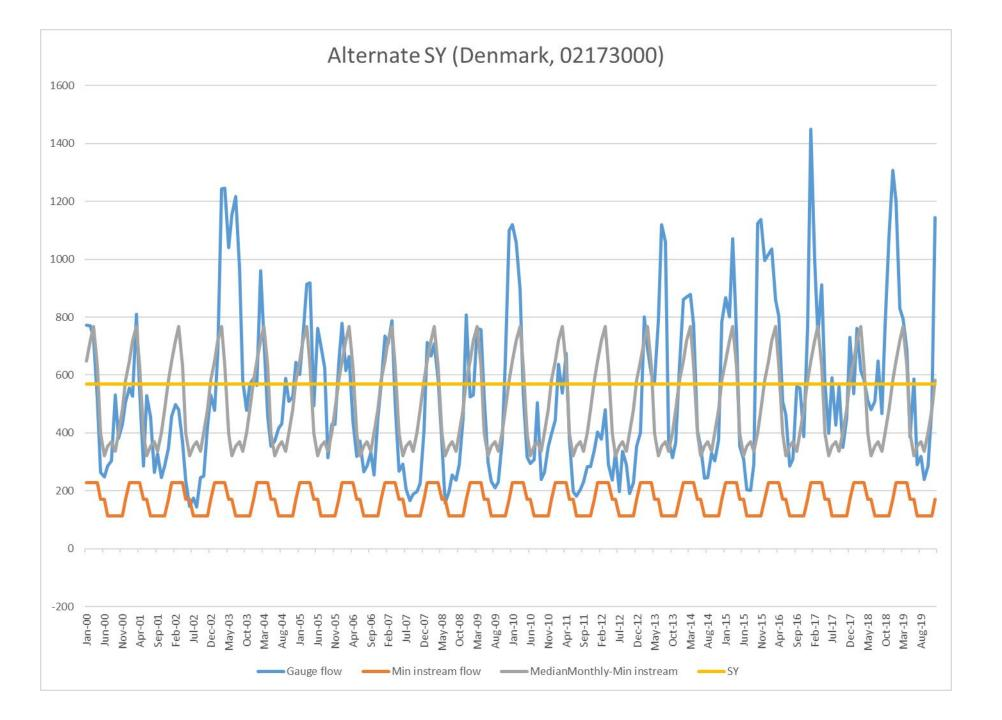


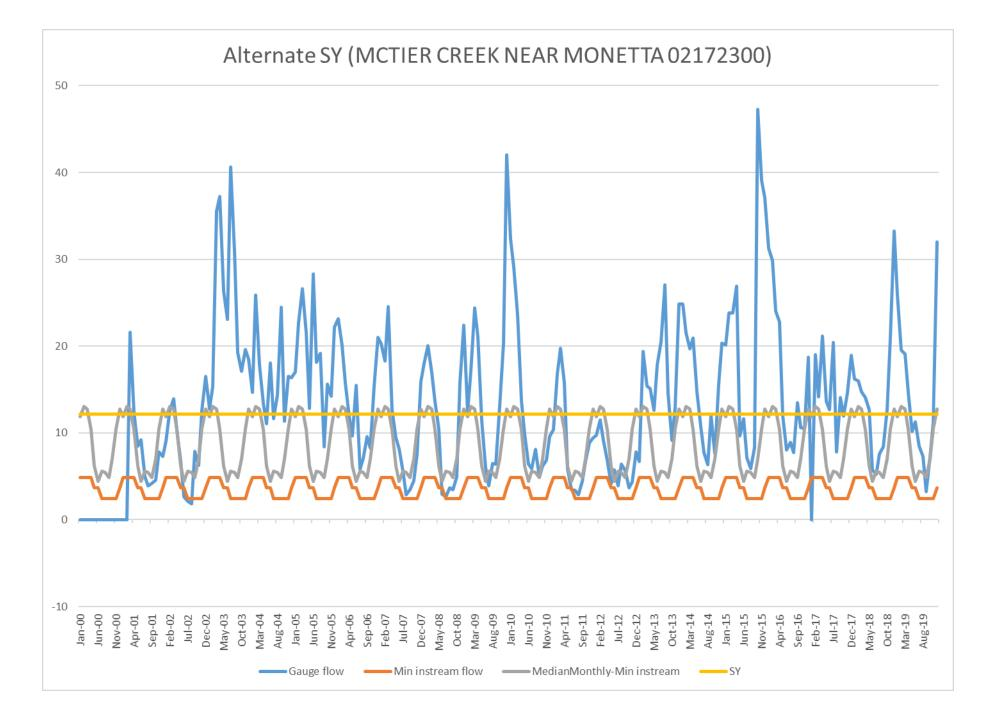














How will alternatives be evaluated?

Is it allowable under current law?

Is it scalable to Statewide Permitting Process?

Is calculation protective of the resource (while still allowing for use of the resource) across varied stream types?

Can the evaluation be done given the Departmental resources?









Status of the Available Safe Yield Across South Carolina's Watersheds



January 2020

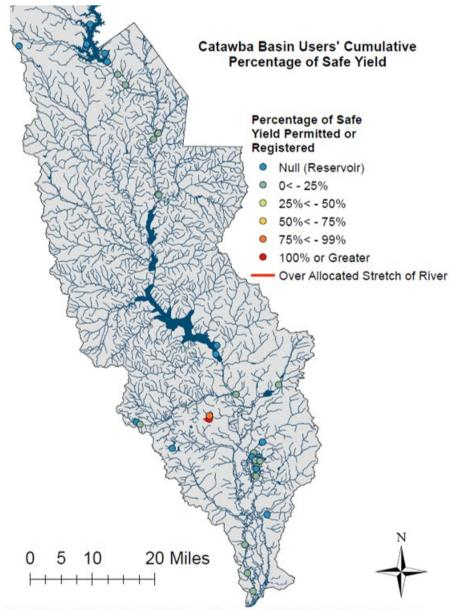


Figure 19: Map of Catawba Basin with Intakes and Percentage of Safe Yield Permitted or Registered



Discussion

What other criteria should be considered for alternative safe yield calculations?

Are there specific scenarios that should be considered?



Meeting #2 (February 18 th)

Evaluate alternative calculations submitted by the work -group. (Please submit by February 8)

Do we need more time at each meeting?

Chec South Carolina Department of Health and Environmental Control

CONTACT US

Alex Butler

803-898-3575

butlerap@dhec.sc.gov

Stay Connected









